

THE TAWAS HERALD

SEVENTY-FIRST YEAR

Five Cents Per Copy

TAWAS CITY, MICHIGAN, THURSDAY, FEBRUARY, 24, 1955

Two Dollars Per Year

NUMBER 8

Florida, where she will spend a

Monday.

Mr. and Mrs. Gordon Huck at-

Mr. and Mrs. Gondon Index at tended the Consumers Power Company birthday dinner at Bay City last Thursday. Mr. and Mrs. John Dodson, Mr. and Mrs. Bert Yanna and Mr. and Mrs. Lee Hosbach attended the committee chairman Mrs. Lee Hosbach attended the committee chairman

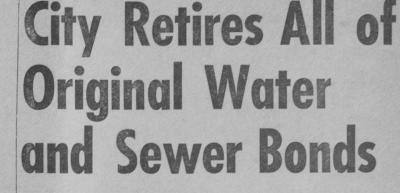
Mrs. Edward Mielock of De-troit and Tawas City left Wed-nesday by plane for Sarasota, Florida, where she will smoot a few weeks with her brother and wife, Mr. and Mrs. M. J. Sands. Mr. and Mrs. John Dodson at-tended the funeral services for Peter Jerome of Bay City on Moneau Monaay. Mr. and Mrs. William Ulman, and Mr. and Mrs. Edward Krumm attended the funeral of Hiram Ulman of Mount Clemens on Sat-

Mr. and Mrs. John Dodson, Mr and Mrs. Bert Yanna and Mr. and Mrs. Leo Hosbach attended the Consumers Power Company's birthday dinner held at the Wenonah Hotel last Thursday evening. Mr. Dodson received his 10-year service pin.
Mrs. Lottie Burch has returned home from a four-month visit in Detroit with relatives.
Henry Kane and sister, Mrs. Floyd Schneider, of Flint visited their father, Charles Kane, who is very ill, on Monday.
The Rev. Charles E. Mercer spent Monday in Lansing on busi-ness.
Byron Brooks returned home Monday from the Saginaw Gen-eral Hospital where he wasa patient the past week.
The Tawas City Garden Club will meet next Tuesday, March 1, will meet next Tuesday, March 1,
Charles E. Mercer spent Monday in Lansing on busi-ness.
The Tawas City Garden Club will meet next Tuesday, March 1,
Charles E. Mercer spent Monday in Lansing on busi-ness.
The Tawas City Garden Club will meet next Tuesday, March 1,
Charles E. Mercer spent Monday in Lansing on busi-ness.
The Tawas City Garden Club will meet next Tuesday, March 1,
Charles E. Mercer spent Monday in Lansing on busi-ness.
The Solvious that the experi-ence had in this county during the past year has awakened the memMarch 1, the statement included herewith, statement included herewith, statement included herewith, statement in the source of much of the monies received, indicates con-clusively how widespread the effort, and many different individuals and patient the past week.
The Tawas City Garden Club
Mill meet next Tuesday, March 1,
Mill meet next Tues



Discussing the possibilities of the Detroit Red Wings for the coming year are Mayor Elmer Werth and Mayor George W. Myles, pictured above with Jack Adams, general manager of the team, and Al Nagler (right) Stroh's radio network sportscaster.

Tawas Mayors Reigns as Queen at Tawas Area Homecoming



During a discussion of the an-

nual budget Monday night, Al-bert H. Buch, city clerk, told Ta-

was City Council members that Exchange Now Operating the original issue of general ob-ligation water bonds sold by the city on September 1, 1935, would be retired in April of this year. The original bond issue was for \$15,000 and undertaken during WPA days for financing the con-struction of a water works sur-

struction of a water works sys-tem in the city. In 1953 and 1948 two other water and severe booten In 1953 and 1948 two other water and sewer bonds amounting to \$25,200 were retired by the city. Both of these were sold dur-ing WPA days. The council approved recom-the council approved recom-

The council approved recom-mendations of the city park board which would exchange a piece of land 20 by 180 feet from the east and 20 by 180 feet from the feet feet feet feet feet and 20 by 180 feet from the east and 20 by 180 fee

Refired PowerCompanyOfficial DiesPeter Jerome, retired superintendent of distribution for Comsumers Power Company and well
known in this area, died SaturdayIand 20 by 180 feet from the east
end of the park for a strip of
land of equal footage fronting on
tawas Bay and adjoining the
park property.Ind 20 by 180 feet from the east
end of the park for a strip of
land of equal footage fronting on
tawas Bay and adjoining the
park property.Ind 20 by 180 feet from the east
end of the park for a strip of
tawas Bay and adjoining the
park property.Ind 20 by 180 feet from the east
end of the park for a strip of
tawas Bay and adjoining the
park property.Ind 20 by 180 feet from the east
end of the park for a strip of
tawas Bay and adjoining the
park property.Ind 20 by 180 feet from the east
end of the park for a strip of
tawas Bay and adjoining the
park property.Ind 20 by 180 feet from the east
end of the park for a strip of
tawas Bay and adjoining the
park property.Ind 20 by 180 feet from the east
end of the park for a strip of
tawas Bay and adjoining the
park property.Ind 20 by 180 feet from the east
and of equal footage fronting on
tawas Bay and adjoining the
park property.Ind 20 by 180 feet from the east
and of equal footage fronting on
the land exchange would give
of the Michigan Independent
Telephone Association;Ind 20 by 180 feet from the east
sumers Power Company and well
known in this area, died SaturdayInd 20 by 180 feet from the east
throw operation in the park
throw operation in the park
throw operation in the park
throw operation in the park
throw operation in the park<b



Retired Power

millee members are Mrs. Vidor Mrs. Bertes Mielock, Mrs. Bet

A refit from S. George Knicker.
 Mr. and Mrs. George Knicker.
 Mr. and Mrs. George Anominations of the verse f. B. Lomas, city elerk; and miss estater Look were Bay
 Washington's Birthday
 Pot-Luck Supper
 A Washington Birthday supper viel a day may follow will be served at the Masonic Temple Fridag versing, February 25, at 6:30. Masons, Eastern Stars and families of the Tawases are leaved at the Amsons will follow with a party ticket at the meeting.
 A Washington Birthday supper viel ad a friesments will be served at the Masonic the tawase of the degree and the degree acherns will be served at the Masonic the tawase of the tawase are of the degree acherns will be served at the College at a friesments will be served at the College at a friesments will be served at the College at a friesments will be served at the College at a friesment will follow will be served at the College at a friesment will follow will be served at the College at a friesment will follow will be served at the Summer will follow will be served at the sumper.

agricultural engineering build-

losco County Teams Draw ing. rating in the parliamentary pro-cedure contest held in Whittefor March Tournaments

Pairings for Iosco County high school basketball teams entered in district tournaments during the first week in March are as fol-



THE TAWAS HERALD 1884property a school would tend to
retard industrial growth in the
area and slow up future economic
assistance for the people of the
area which is so needed to further
develop year round incomes for
our residents.Degin Letter Services
The congregation of the
Whittemore, Hale, and Turner
Methodist Churches will partici-
pate in a weekly Lenten program
beginning this week.
Each Tuesday night through

ESTABLISHED 1884

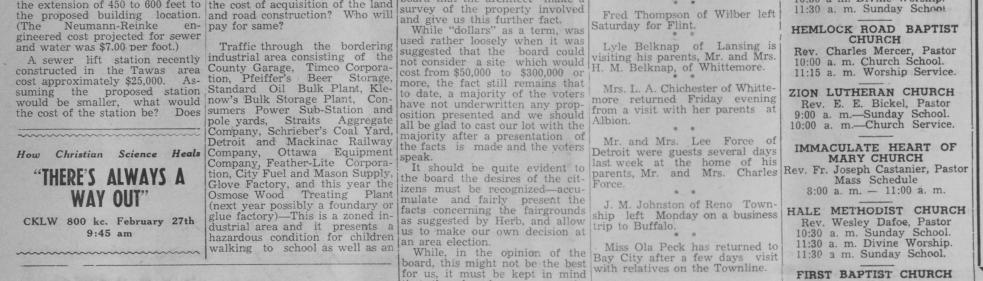
408 Lake Street

Entered at the Tawas City Postoffice July 12, 1884, as Second Class Matter, under Act of Mar ch 1, 1879.




P. N. THORNTON and SONS, PUBLISHERS





JOHN

point of construction should the school be built on the Fairground Site? According to East Tawas council authority. East. Tawas would supply sewer and water as well as a lift pump for sanitary sewer to the 'proposed site and 100 feet on the fairgrounds property. It is our understanding that the East Tawas cost would be for ap-proximately 800 feet and the school district would then finish the extension of 450 to 600 feet to the proposed building location. (The Neumann-Reinke en-gineered cost projected for sewer



DAY

LOOKING

While, in the opinion of the board, this might not be the best for us, it must be kept in mind that the board represents the board represents the

unsatisfactory location for an ed- Methodist Churches to

Also, by utilizing industrial Begin Lenten Services

Committee for a School Herbert Cholger, secretary,


Dear Editor: In response to the letter of Herb Cholger, appearing in the Tawas Herald last week and which was also handed to the board of edu

Lenten service will be held in the

ucational institution.

also handed to the board of edu-

o solve our problems to the sat-sfaction of the majority. Let's all join Herb's committee or a school and have one. Yours truly,



METHODIST CHURCHES OF THE TAWASES ST. PAUL'S LUTHERAN CHURCH Benjamin C. Whaley, Pastor Hale 407 Newman Street, East Tawas Worship Services 10:00 a. m. Tawas City. Pastor Clement

10:00 a. m. Morning Worship. 11:00 a. m. Sunday School.

ST. JOSEPH CATHOLIC CHURCH TAWAS CITY BAPTIST orner of Lincoln and Wilkinson Streets, East Tawas Rev. Fr. Robert F. Neuman,

Pastor Sunday Masses 7:00; 8:15; 9:30; 11:00; 12:00 a

EMANUEL LUTHFRAN CHURCH

(Wisconsin Synod) Tawas City Rev. Leonard Newman, Pastor 10:00 a. m. Divine Service.

11:15 a.m. Sunday School. ship Service.

Rev. Charles Mercer, Pastor 405 Second Avenue, Tawas City 10:00 a. m. Church Service. 11:00 a. m. Church School. 8:00 p. m. Church Service

CHURCH

REORGANIZED CHURCH OF IESUS CHRIST LATTER DAY SAINTS

Roy Wright, Pastor 10:00 a m. Church School. 11:00 a. m. Worship Service. 7:30 p. m. Worship Service. 8:00 p. m. (Wednesday) Wor-

UNDER NEW OWNERSHIP

WE HAVE LEASED THE

Trinklein Sunoco Service

TAWAS CITY ON SOUTH U. S. 23



and extend an invitation to all old and new customers to stop in and get acquainted. We offer the same Quality Sunoco Service.

RALPH PION

WINTER HOURS 8 AM to 9 PM

Complete Line of Kelly Tires, Used Tires, **Batteries** and Accessories

Stop in and Check Our Bargains!



NOT

charged with the responsibility 10 Years Ago—February 23, 1945.

r problems to the sat r problems to the sat f the majority. join Herb's committee ol and have one. Yours truly, E. D. Durant, chairman, Citizens' Committee for Better Schools. to the Detroit Times where he was employed for a number of vears. * * Cound Christian Science The Tawas Herald. Completing his apprenticeship here, he went to the Detroit Times where he was employed for a number of vears. * * Cound Christian Science The vital need for proofs Christian power will be stressed in the lesson-sermon entitled "Christ Jesus" to read at Chris-tian Science services on Sunday. from the Bible in-

this week.

11:15 a. m. East Tawas Sunday School 10:00 a. m. East Tawas.

11:15 a. m. Tawas City GRACE LUTHERAN CHURCH Corner of Main and Lincoln Streets, East Tawas

Rev. Robert E. Nelson 9:45 a. m. Sunday School. 11:15 a. m. Morning Worship.

THE TAWAS HERALD

Rev.

Rev. Richard Jennings, Pastor 8:00 a. m.—Holy Communion. 11:00 a. m.—Morning prayer, with Holy Communion celebrat-ed on the 1st and 3rd Sundays of each month.

FIRST BAPTIST CHURCH

Hale Rev. Jack Richards, Pastor 10:00 a. m. Bible School.

WHITTEMORE METHODIST

CHURCH Rev. Wesley Dafoe, Pastor 10:30 a m. Divine Worship. 11:30 a. m. Sunday School



FREE PROGRAM FOR

FARM FAMILIES ON

Five Color Films to Be Shown

DEERE

"Miss Hattie," a full-color, feature length movie, will be part of the entertainment offered farmers who attend the John Deere Day program to be given by Hale Hardware and Implement Company

Farmers of the area and their families will be guests program includes the film, of Hale Hardware and Implement Company at a John story of a displaced person Deere Day program to be from Central Europe and the held at the Hale Community amazing discoveries he makes Building on Thursday, March of modern farm life in Amer-

begin at 10:30 a. m., will fea- newsreel type of picture deture the full-length, full-col- picting the unusual in farmor movie, "Miss Hattie," a ing practices; "What's New film story based on the life for 1955," a preview of new of the music teacher in a farm equipment that will be small town. The picture fea- available during the coming tures a cast of leading Holly- year; and several short subwood players and was filmed jects. especially for John Deere by the Wilding Picture Pro- charge, the show is absoluteductions of Chicago and Hol- ly free to all farmers, their lywood

"Freedom for Eric," the ica. Additional films to be shown farmer guests that day The program, which will are "Oddities in Farming," a

Besides the - feature, the

There will be no admission families and their friends.

Remember the Date and Time-

THURSDAY, MARCH 3, 10:30 A.M. HALE COMMUNITY BUILDING -Sponsored by-HALE HARDWARE & IMPLEMENT COMPANY

40 Years Ago—February 26, 1915. With relatives at East Tawas. 40 Years Ago—February 26, 1913. Leo Steinhurst and Ervin Stark returned to Flint after spending a few days with their parents. Mr. and Mrs. Thomas White have purchased the Dr. R. C. Pochert residence at East Tawas. Leo Steinhurst and Ervin Stark returned to Flint after spending a few days with their parents. Mrs. Clayton Armstrong of Vassar is visiting East Tawas rel-atives. Charles Quick left Saturday for Flint where he will spend a few

Charles Quick left Saturday for Whittemore were visitors at Flint where he will spend a few Traverse City Sunday. days.

days. Mrs. W. H. Murphy and son, Howard, spent a few days at Onaway. Mrs. Ida Thomas of the Hem-stroyed them." Mrs. Ida Thomas of the Hem-stroyed them." The Golden Text is from I John (4:9): "In this was mani-fested the love of God toward us, because that God sent his only Miss Grace Richards, attending the University of Michigan, spent Detroit visiting her sister. Mrs. Elmer Anschuetz is in begotten Son into the world, that we might live through him."

Edward Stevens of Grand tian Science services on Sunday. Rapids was a business visitor here Selections from the Bible inhis week. Ensign and Mrs. Eugene Lick-thew 5:16): "Let your light so

> see your good works, and glorify your Father which is in heaven." is changed

power of Spirit, as Jesus de





This scene from the motion picture "JOHN WESLEY" shows the 18th century English churchman breaking tradition by preaching in the fields to the Bristol miners. The 77-minute film was produced in the latest Eastman color by the Radio and Film Commission of The Methodist Church in cooperation with J. Arthur Eank. This picture was featured in LIFE Magazine.

The Methodist youth of the Central Sub-District will present the feature length colored film of the John Wesley Story at their next rally on Sunday, March 13, the Boundard Start and children are also special 35mm print of the film from Nashville, in order to be able to use the regular theatre equipment in the community building. The presentation of this inter

at Rose City. The film will be shown at the Rose City Community Building at $\begin{array}{c}
 building.\\
 The presentation of this inter-$ nationally known film is for allnate of this generalarea. It is sponsored by the youth
 film.
 Found in the local Mehodistchurch have been active in thechurch have been active

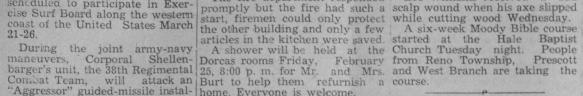


Army Cpl. (Arnold R. Shellen-barger, son of Mr. and Mrs. Jess Shellenbarger, Route 1, Hale, is scheduled to participate in Exer-Curf Peard along the western Curf Peard along the western

'Aggressor" guided-missile instal- home. Everyone is welcome. lation in the Santa Lucia mountains. from naval surface craft will be made on the San Simeon beaches. air force helicopter landed in The Hale Heatth Council met back of the Methodist Church and February 8, with 11 organizations

Corporal Shellenbarger is a then went on its way.

Jess Shellenbarger is able to be pends upon the prosperity of ag-riculture, and no industry or business in the nation should forget this absolute fact.



Friends of Mrs. Nola Butts, who was a former resident of Hale, were shocked to hear of her sud-den death in Detroit. Mr. and Mrs. George Burt had barger and children of Flint spent barger and children of Flint spent

Hale News

a narrow escape when they awoke Wednesday night to find the roof of their home on fire. Clad in their sleeping garments, they drove the tractor to John Webb's and children spent the week-end the week-end at their home here and visited his parents, Mr. and Mrs. William Shellenbarger.

in the Santa Lucia moun-An amphibious landing the Hale school Friday when an Hale Health Council Meeting

LOWER HEMLOCK represented. Prosperity in this country de-Prosperity in this country de-Mr. and Mrs. Andrew An-schuetz spent the week-end in Pontiac with their daughter, Mrs. Keith Humbert, and family. Winfield Scott and daughter, Theresa, of Dearborn and John McArdle of Saginaw spent the week-end at the McArdle home. Mrs. May Laidlaw returned to her home Saturday from Tawas Hospital where she was a patient Mr. and Mrs. Andrew An- ects. needed, then he refers the

patients to a physician. innoculations Children's are Mrs. Floyd Teall and two given free. Due to under-staffing, it would be impossible for Dr. Crandall to organize a clinic at Hale. Children of pre-school age can be examined at the Hale

school whenever he visits. Several members of the council visited Fairview Clinic and the Mio hospital which is under con-struction. Vital information was acquired and everyone will be

the council is urged to attend.

the council is urged to attend. Mrs. Wagner attended the council meeting and asked to have a new "Cancer Drive" chair-month the drive is launched. The possibility of a supper being possibility of a supper being Flint with relatives and friends. given for the benefit of the drive has been suggested. Other sug-Mr. and Mrs. Leonard Hosbach, gestions would certainly be ap-preciated. Mr. and Mrs. Delbert Albertson, the next meeting is to be Mr. and Mrs. Arthur Wendt of March 5 at the leader's home.

Tawas City, Mr. and Mrs Edward

Sandra Greve to Attend

Lansing Safety Meeting

Rural Agricultural School at the Governor's Conference on Safety

Sandra Greve,

February 18 and 19.

Love Home Demonstration Group Cake decorating was the topic for the recently organized Love District Home Demonstration Group, which met at the Love Hall Monday evening Each and Mr. and Mrs Edward Nelkie and Mr. and Mrs Wilmer Frank at her home Sunday eve-ing in honor of her husband's birthday anniversary. Mrs. Curry served a delicious meal to the Group, which met at the Love served a delicious mean to the Hall Monday evening, February 14. The vice-chairman, Mrs. Lloyd Murray, instructed the East Tawas called on Edwin orange for

by the Dooley.

A dainty lunch of cake and the John Katterman Sr. home Irvin Biggs is employed at coffee was served at the close an National Gypsum Company. first openhouse event where both enjoyable evening.

With the losco 16-year-old daughter of Mr. and Mrs. Robert Greve of Hale, was selected to represent Plainfield Township

By DOROTHY SCOTT

which was held at Kellogg Cen-ter, Michigan State College, East Lapsing, on Friday and Saturday, Club Leaders, Standish, 10:00 1a. m.

February 18 and 19. Sandra is a junior at the Hale high school and recently com-pleted a course in driver educa-tion, passing the car operator's license test administered by Deputy Sheriff Leon Putnam. The conference was sponsored by the Department of Public In-

Deputy Sheriff Leon Putnam. The conference was sponsored by the Department of Public In-struction and the Youth Advisory Council of the Michigan Youth Commission. The conference was for young people from 15 to 19 years of age, selected from school systems with outstanding traffic safety programs. **March** meeting of our own 4-H Club leaders council. "Topnotch" is the word to describe the 4-H Club meeting at Reno Township Hall on Wednes-day, February 16, where the the young people presented their first 1955 openhouse event. There were knitting and electrical ex-thibits, while the food preparation girls served cocoa and cookies re-treshments to demonstrate from freshments to demonstrate from their first and second food proj

the projects being finished were and electrical; Dewayne Durant, planned a schedule of meetings completed by 100 percent of electrical; Gale Durant, electrical; for the next seven weeks. those who started. The girls made electrical project, a second place clothing exhibits and the gun project award, made by Con-safety project is completed ex- sumers Power Company. Secretary of Defense Wilson

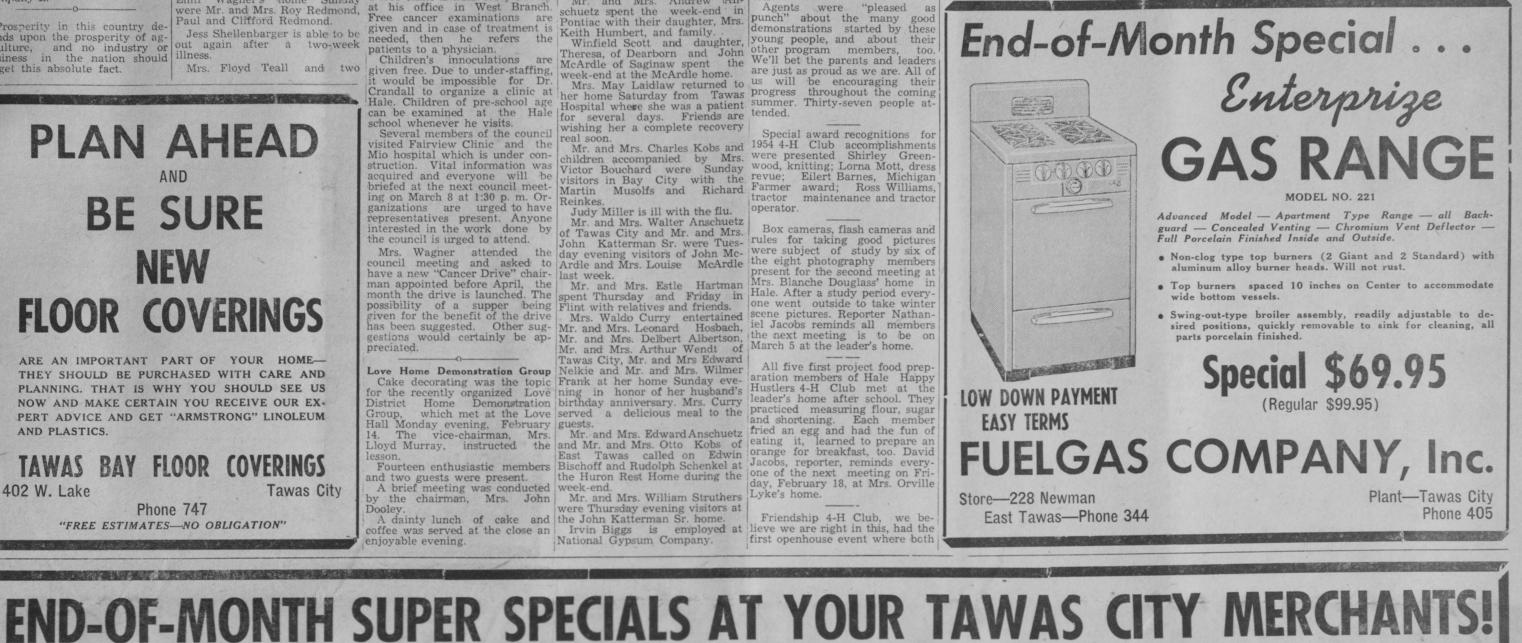
urged congress to boost military pay and benefits by \$730,000,000

pleased to see continued and im

Dairy, electrical and handicraft projects are underway for the second round of project activities in this club for 1955. The program included the second round of the second round of project activities The program included the second round of the second round rou

The program included several Judy Ulman was selected as re-as dangerous as the man who The man who knows it all is demonstrations which we will be porter and tells us that they knows nothing.





AND **BE SURE** NEW FLOOR COVERINGS

PLAN AHEAD

ARE AN IMPORTANT PART OF YOUR HOME-THEY SHOULD BE PURCHASED WITH CARE AND PLANNING. THAT IS WHY YOU SHOULD SEE US NOW AND MAKE CERTAIN YOU RECEIVE OUR EX-PERT ADVICE AND GET "ARMSTRONG" LINOLEUM AND PLASTICS.

TAWAS BAY FLOOR COVERINGS 402 W. Lake Tawas City Phone 747 "FREE ESTIMATES-NO OBLIGATION"

Hospital where she was a patient summer. Thirty-seven people at tended. wishing her a complete recovery Mr. and Mrs. Charles Kobs and 1954 4-H Club accomplishments real soon. children accompanied by Mrs. were presented Shirley Green-Victor Bouchard were Sunday wood, knitting; Lorna Mott, dress visitors in Bay City with the revue; Eilert Barnes, Michigan Martin Musolfs and Richard Farmer award; Ross Williams, tractor, mointerest briefed at the next council meet-ing on March 8 at 1:30 p. m. Or-ganizations are urged to have Judy M Judy Miller is ill with the flu. Mr. and Mrs. Walter Anschuetz of Tawas City and Mr. and Mrs. representatives present. Anyone interested in the work done by

East Tawas called on Edwin Fourteen enthusiastic members Bischoff and Rudolph Schenkel at Jacobs, reporter, reminds every one of the next meeting on Fri

A brief meeting was conducted Mr. and Mrs. William Struthers Mr. and Mrs. William Struthers

Lyke's home. were Thursday evening visitors at

Friendship 4-H Club, we be lieve we are right in this, had the

Box cameras, flash cameras and rules for taking good pictures one went outside to take winte scene pictures. Reporter Nathan

iel Jacobs reminds all members the next meeting is to be on

operator.



practiced measuring flour, sugar and shortening. Each member fried an egg and had the fun of eating it, learned to prepare an orange for breakfast, too. David



OREAL ESTATE TRANSFERS

233, Lake Huron Sand Beach. Morris Camisky to Albert O. Hoeft and wife, Lot 4, Block 78, Emery Brothers Addition to East Emery Brothers Addition to East to William L. O'Farrell and wife,

50 Custom Royal Lancers given away free!

It's fun! It's easy! A contest every day!

SEE YOUR DODGE DEALER

Walter W. Alschbach and wife to Darrell E. Folsum and wife, Lots 2, 3 and 4, Tawasentha Sub-

Arthur Coash and wife to Thomas B. Shively Sr. and wife, Lot 110, Lake Huron Beach Subdivision

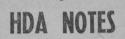
PILES SHRUNK

without surgery! IN CASE AFTER CASE PAIN STOPPED

NEW STAINLESS FORM new ALSO AVAILABLE! In 90 % of cases of simple piles— tested by doctors — amazing Page AVAILABLE! — amazing Pazo Ointment stopped bleeding, re-duced swelling, healed cracking... WITHOUT SURGERY! Pain was stopped or materially reduced. Pazo acts to soothe, relieve itching instantly. In tubes, also modern Suppositories. Get Pazo® at drug-gists for wonderful fast relief.

a new





H. York and wife, Lot 14, Block

Earl Bielby and wife to Steve L.

Mitchell Jr. and wife, Lot 4, Block 3, 1st Addition to Super-

risor's Plat of Timbered Shores

Shores Subdivision.

First Addition to Timbered

Friday, February 25-Home

Alfred Anderson and wife to Grace A. Cuvrell, Parcel in Government Lot 2, Section 1,

Jacobs.

the second second

TAKE

COMMAND...

Get the Thrill

First Hand

Big "Get The Thrill"

Contest Going On

Right Now At Your

Dodge Dealers!



These leaders will teach mem-bers of the local home demon-stration groups what they have learned, which is the true mean-ing of "extension", extending the information to others.

Mrs. Charles Attwell writes that the six women who spent an afternoon last week with Mrs. Bruno Antzak, Alcona County ploring her textile painting hobby to learn more about the art which they can practice themselves were agreed that it was a profit-able and enjoyable time that wort timid ones as well or the coarse stems are frequent causes of lambing paralysis. Here are the prevention measures. Make certain that all ewes, including the older and can give farmers right now they Bruno Antzak, Alcona County home demonstration member, ex-

able and enjoyable time that went with lamb, get their share of the best feed. Don't make them eat the stems refused by the rest of Ralston, a dairy researcher, works too fast.

Attending with Mrs. Attwell were Mrs. Frank Abbinante, Mrs. Orville Lyke, Mrs. Donald Stilts, In some

before lambing. It may be neces- cows with certain characteristics,

Mrs. Andrew Klinger was hostess last Thursday for a num-ber of women interested in start-ing one or two new home dem-onstration groups south of Tawas City and along the Townline Road area. In the conversation we learned of interest among a Road area. In the conversation we learned of interest among a number of young women in Tawas City. Recently, several tioned they would like to belong. To organize a new group calls for the interest of at least eight,

period. Farmers will not be pen-alized on future allotments be-

cause of bad weather. Although he doesn't operate it

the Michigan dairy farmer now has a machine that will help boost nis income.

It's the International Business Machine (IBM), the same devise used by the FBI to track down criminals of a certain type.

Friday, February 25—County advisory board meeting, Grant Township Hall at 8:00 p. m. Tuesday, March 8—Regional soil conservation district meeting, the machinery for much the same purpose. It detects free-loaders and profit stealers in their dairy herds. The machinery is located at free-loaders and profit stealers in their dairy herds.

T24N R9E.
T24N R9E.
Peter Beckett and wife to Abrer F. Klees and wife to Subdivision.
William H. Cramer and wife to Abrer Q. T24N
William H. Cramer and wife to Subdivision.
William H. Cramer and wife to Abrer Q. T24N
R8E.
Phillip A. Watts and wife to Robert E. Sharp and wife, Parcel in W½ of NE¼ Section 29, T22N
R6E.
Phillip A. Watts and wife to Robert E. Sharp and wife, Parcel in W½ section 29, T22N
R6E.
Phillip A. Berry and wife to Robert E. Sharp and wife, Parcel and Wife, Parcel in W½ of NE¼ Section 29, T22N
R6E.
Phillip A. Berry and wife to Robert E. Sharp and wife, Parcel and Wife, Parcel in SW¼ Section 29, T22N
R6E.
Phillip A. Berry and wife to Robert E. Sharp and wife, Parcel and Company's Addition to Tawas 23, Lake Huron Sand Beach.
Morris Camisky to Albert O.
Morris Camisky to Albert O.
Her K. Bersonell and wife to Abreat A. Brownell and wife to Aread and the part of the section 29, T22N
Mare Yourn, Lots 322 and Company's Addition to Tawas 202, Lake Huron Sand Beach.
Morris Camisky to Albert O.
Her K. Brownell and wife to Albert O.
Mare Mare Yourn, Lots 322 and Sate Highway De- Barkman, Lots in Anderson's Bay
Mare Science Albert A. Brownell and wife to Abrer Mare Yourn, Lots 322 and Company's Addition to Tawas 2014 604 78.
Mare Yourn, Lots 322 and Sate Differ and Company's Addition to Tawas 2014 604 78.
Mare Yourn, Lots 322 and Sate Differ and Company's Addition to Tawas 2014 600 p.m. There will be social Security." Plainfield Township Hall 600 p.m. There will be social Security." Plainfield Township Hall 8:00 p.m. There will be social Security." Presentatives and Evert Elwood present.
Mare Yourn, Lots 322 and Sate Differ and Your State Differ and Your State Differ and Your State Differ A Brownell and wife Lots 78.
Mare Yourn, Lots 322 and Sate Mare Your

and Everett Elwood present. Thursday, March 17—State meeting of artificial breeders as-sociation at Michigan State College dairy department.

THE TAWAS HERALD

FARM

By MARVIN DAVENPORT

County Agricultural Agent

sociation at Michigan State Col-The DHIA group has seen the Parcel of land in SE¹/₄ of SW¹/₄ Section 4, T21N R5E. William O'Farrell and wife to Nelson C. Provoast and wife, Friday, February 25—Home Training Nelson C. Provoast and wife, Friday, February 25—Coopera-Nelson C. Provoast A. Provo sheep meeting tour.

lowup analysis. Only the right interpretation of the records

Ewes are beginning to lamb. make them valuable.

RSE.Alfred Anderson and wife to
Grace A. Cuvrell, Parcel in
Hall, 8:00 p. m.Board meeting at Grant Township
Hall, 8:00 p. m.Ewes are beginning to lamb.Interpretation of the Peords
make them valuable.122N R6E.Minutes versus money in the
home kitchen will be the big
topic of conversation at the leader
training meeting for home dem-
onstration leaders on Friday,
Teter Beckett and wife, Lots 6
and 7 Block 1, Tawasentha Subdivision.Minutes versus money in the
home kitchen will be the big
topic of conversation at the leader
training meeting for home dem-
onstration leaders on Friday,
Block 1, Tawasentha Subdivision.Ewes are beginning to lamb.
Martin Mrock of Tawas City and
phillip Watts of Grant Township
have already had lambs added to
amother the ewe can be depends a
their flocks. How strong these
lambs will be and how good a
mother the ewe can be depends a
their flocks. Lambing paralysis. Lambing paralysis often develops in ewes
apart of he cooperative noon
luncheon.Ewes are beginning to lamb.
Martin Mrock of Tawas City and
Peter Beckett and wife to Den-
nis A. Poschak, Lot 6 and 7,
Block 1, Tawasentha Subdivision.Interpretation of the evelops
tames suffering losses due to
amother the ewe can be depends a
paralysis often develops in ewes
paralysis often develops in ewes
apart of he cooperative noon
luncheon.Interpretation of the evelors
the dairy here improvement
association supervisor can
specialist at Michigan State
college, says that ewes need
enough feed for themiselves plus
feed for their own unborn lambs.
He says the trouble may develop
frametar and figures are the checked
twice to make sure they are checked
twice to make sure they are checked
to the group leaders.Besides, the moc

chance to eat. Blank says that feeding badly weathered hay and forcing the flock to eat even the coarse stems ready with Johnson to aid the

on this information. Orville Lyke, Mrs. Donald Stills, Mrs. Herman Drengberg and Mrs. In some cases it is necesary to feed a grain a month to six weeks flick out all of the records of

Countersigned,

of Michigan and makes and files this petition under, by virtue of and pursuant to the provisions of Act No. 206 of the Public Acts of 1893, as the AuSable river, th N along the AuSable river, th N along amended, and Act No. 126 of the Public Acts of 1933, as amended;3195246.192. That Schedule A annexed hereto is the tax
record required by the act first above mentioned
and contains the description of all lands in the
aforesaid county upon which taxes, which were
remained unpaid for more than one year after
they were returned as delinquent, the description
of all lands in said county heretofore bid off in
the tax for which such lands were sold to
the tax for which such lands were sold to
the description of all lands in said county which
are delinquent for any installment of taxes under
the provisions of the act last above mentioned;3195246.1931952100 ft the
W R-W of US-23 & the N bank of the AuSable
River, th N along the W R-W of US-23 100 ft, th
W to the E bank of AuSable River, th along sd E
bank 100 ft M or L to a pt which is W of the POB,
the 200841952100.7451952100.7461952100.7461952100.7471952100.7481952100.7491952100.7491952100.7491952100.7491952100.7491952100.7491952100.7491952100.7491952100.74910109101091011910119101191011910119101191011<t 1952 46.19

ANNUAL TAX SALE

STATE OF MICHIGAN IN THE CIRCUIT COURT FOR THE COUNTY OF IOSCO IN CHANCERY

In the Matter of the Petition of Victor Targonski, Auditor General of the State of Michigan, for and in behalf of said State, for the sale of certain lands for taxes assessed thereon.

No. 2041 On reading and filing the petition of the Auditor General of the State of Michigan praying for a decree in favor of the State of Michigan, against each parcel of land therein described, for the amounts therein specified, claimed to be due for taxes, interest and charges on each such parcel of land, and that such lands be sold for the amounts so claimed by the State of Michigan. It is ordered that with the state of Michigan. Town No. 21 North Range No. 7 East That part of Govt Lot 1 lying E of US 23 Hwy & N of a line com at a pt on the shore of Lake Huron N 28° 15′ E 150 ft from the NE cor of Wallace Clark's Bayshore Sub to the W line of Govt Lot 1 exc a par of land com at the int of the E line of US 23 Hwy with the W Sec line th E'ly 150 ft th N'ly 150 ft th W to the NW cor th S to POB 1 1952 100.30

SCHEDULE "A"

TAXES OF 1952 AND PRIOR YEARS

ALABASTER TOWNSHIP

Years for Total of Taxes

Which Interest and Delinquent Charges Due From To In Said Years of o V Inclusive Dollars Cents

The amounts so claimed by the State of Michigan. It is ordered that said petition will be brought of losco, State of Michigan, on the 22nd day of this Court, to be held at Tawas City in the Courty of losco, State of Michigan, on the 22nd day of march A.D. 1955, at the opening of the Court on that day, and that all persons interested in such lends or any part thereof, desiring to contest the ien claimed thereon by the State of Michigan, for such taxes, interest and charges, or any part thereof, shall appear in said Court, and file with the clerk thereof their objections thereto on or before the first day of the term of this Court above mentioned, and that in default thereof the same will be taken as confessed and a decree will be taken and entered as prayed for in said petition for which a decree of sale shall be made will be sold for the several taxes, interest and charges thereon as determined by such decree, on the first Tuesday in May thereafter, beginning at 10 o'clock a.m. on said day, or on the day or dy subsequent thereto as may be necessary to com-plete the sale of said and and the cach hered there and there made will be a public sale, and eacre in the first Tuesday in the office of the County Treas-urer, or at such convenient place as shall be selected by him at the county seat of the County of losco State of Michigan; and that the sale the and there made will be a public sale, and eacre

and there made will be a public sale, and each parcel described in the decree shall be separately exposed for sale for the total taxes, interest and N 50 ft of S 520 ft of Govt Lot 2 W of US Hwy 1952 charges, and the sale shall be made to the person 11 paying the full amount charged against such parcel, and accepting a conveyance of the smallest undivided fee simple interest therein; or, if no person will pay the taxes and charges and take a conveyance of less than the entire thereof, then the whole penel shell be offered and cold if one Supervisor's Plat of Wallace Clark's Bayshore Subdivision 1952 1952 the whole parcel shall be offered and sold. If any parcel of land cannot be sold for taxes, interest and charges, such parcel shall be passed over for Lot 58 exc E'ly 100 ft Lot 60 Lake Huron Beach Subdivision 1952 1952 the time being, and shall, on the succeeding day, Lot 66 or before the close of the sale, be reoffered, and if, $N\frac{1}{2}$ of Out Lot B 1952 1952 on such second offer, or during such sale, the same cannot be sold for the amount aforesaid, the the S1/2 of Out Lot B 1952 County Treasurer shall bid off the same in the

AuSABLE TOWNSHIP

County Treasurer shall bid off the same in the name of the State. Witness the Hon. Herman Dehnke, Judge, and the seal of said Circuit Court of Iosco County this 12th day of January A.D. 1955. E 60 ft to POB

3

3

1952 8.95

1952

1952

70.98

6.49

Part of Govt Lot 5 bd on the N by the S line of Loud, Gay & Co's 2nd Add to the Village of Oscoda, on the W by the E line of Lake St & E R-W line of US-23, on the S by the S line of Govt George A. Prescott, Clerk. Lot 5, & on the E by Lake Huron, exc beg 121 ft S of the SW cor of Lot 12 Blk 8, th E 150 ft, th S 36.5 ft, th S 53° 15' W 88.1 ft, th S 36° 45' E 200 ft, th S 53° 15' W 100 ft to US-23 R-W, th N 36° 45' W 200 ft to the cor of US-23 & Lake St, th N

STATE OF MICHIGAN

IN THE CIRCUIT COURT FOR THE COUNTY OF IOSCO IN CHANCERY

HERMAN DEHNKE. Circuit Judge

on E R-W of Lake St 150 ft to POB In the Matter of the Petition of Victor Targonski, Auditor General of the State of Michigan, for and in behalf of said State, for the sale of cer-Part of Lot 5 beg 918 ft N of the int of US-23 & tain lands for taxes assessed thereon. To the Circuit Court for the County of Iosco, US-23 R-W 100 ft, th W to AuSable river, th S along the AuSable river 100 ft, th E to POB. in Chancery:

Victor Targonski, Auditor General of the State of Michigan, respectfully shows unto the Court: That part of Govt Lot 5 com 1080 ft S of the SW

That he is the Auditor General of the State of Oscoda, th N 80° 15' E to W R-W line of US-23

66.56 14.18

32.26 46.20 21.79

4.02 4.02 26.88 21.79



ublished in cooperation with Electric Appliance Dealers by Consumers Power C

To organize anew group calis for the interest of at least eight better 10 or 12, women. This better 10 or 12, women. This is the extension arrow of the untaken to be a group now, but just haven't expressed the desire, why not do is now and help swell the number arrow of the unfavorable as concerned to the extension service office. We will help you get together. The community near Mrs. Kingger are several women ready to organize. The group selected Mrs. Hattle Kohn as chairman and Mrs. Lucille Phillips, secretary, believing that more women will be interested when they know there will be a group. You might like to get in touch with the wheat yields 14.8 bushels less that wheat yields 14.8 bushels less that more the in Michigan, spring wheat as the more is for a sounder factor to consider is that for factor to consider is that for more in Michigan, spring wheat is used for miling and breeding program. The is more worded like to see a group organize that ea square the indigen appring wheat is used for miling and breeding program. The is more worder is that for more worder is that for more worder is that for more in factor to consider is that community. When where will be a group. You might like to see a group organize is more and the production?

ized in that community. Why not call her and tell her you would like to join? Eight folks can do it. Careful planning is the secret of a wardrobe of costumes in-stead of a collection of miscel-laneous parts. A general rule for the use of contrasting color, tex-ture or pattern in accessories is: Repeat it only twice in one cos-tume, and at the most repeat it not more than three times. Data the transformation of the secret to more than three times. Data the transformation of the secret to planting and harvesting a good quality spring wheat. Out west, that will qualify for cost-shar-ing under the 1955 program. Many of these practices apply to each farm. This county has been allocated \$20,075 for cost-sharing on these practices. The Agricul-tural Conservation Program for the use of contrasting color, tex-ture, and at the most repeat it not more than three times.

not more than three times. A nation-wide hospital survey has revealed that men patients by outnumbered women patients by 77,720 late in 1953, or 642,156 men to 564,436 women. This was de-spite the fact that an average of one-sixth of all persons admitted to hospitals are expectant women.

creased conservation needs be-cause of diversion of many acres creased from the allotment crops and which, therefore, should be devoted to conservation practices. Practices approved in this county include: Establishment of a permanent vegetative cover for soil protection or as a needed

land use adjustment; application of liming materials; tree plant-ing; permanent pasture improvement; improvement of a stand of forest trees and fencing to pro-tect farm woodland from grazthe construction of oper ditches, sod waterways and in-stallation of tile drains for better farm drainage; winter cover crops and summer cover crops for protection from erosion green manure crops, and estab-lishment of a vegetative cover to protect cropland throughout the 1955 crop year.

1955 crop year. Farmers who have not yet signed request forms for one or more of these practices should do so by February 28, after which the county committee will start making approvals. Later re-quests will be accepted any time during the year, but approvals will depend upon funds avail-able. Requests must be made prior to starting the practice. prior to starting the practice.

Like Lots of Us

"Are you a good extemporan-eous speaker?" "Positively the best. I never remember a thing I wish to say when I get before an audience."

Dated: January 10, 1955

3. That extended separately in said schedule against each description of said lands therein con-tained are (a) the total amount of delinquent taxes upon said description for the non-percent.

tained are (a) the total amount of delinquent taxes upon said description for the non-payment of which the same may lawfully be sold at the next annual tax sale, (b) interest computed there-on as provided by law to the first day of May, next ensuing, (c) a collection fee of four per cent and (d) \$1.50 for expenses, all in accordance with the provisions of the act first above mentioned; A That all of the aforesaid taxes, interest and 4 That all of the aforesaid taxes, interest and 4 That all of the aforesaid taxes, interest and 4 That all of the aforesaid taxes, interest and 4 That all of the aforesaid taxes, interest and 4 That all of the aforesaid taxes, interest and 4 That all of the aforesaid taxes, interest and 4 That all of the aforesaid taxes interest and 4 That all the tax and 4 That all the tax and 4 That takes tax and 4 That takes t

4. That all of the aforesaid taxes, interest and charges are valid, delinquent and unpaid, and have remained delinquent and unpaid for sufficient time to authorize and require as provided by the foregoing acts, the sale of the aforesaid 4° E 70 ft to POB 4° E 70 ft to POB 4° E 1952 41 20 by the foregoing acts, the sale of the aforesaid parcels of land against which they were assessed and are extended in said schedule at the next annual tax sale for the non-payment thereof, and that the said taxes, interest, collection fee and expenses so extended in said schedule against each parcel of land therein described constitute a valid lien upon each of the said several parcels of land described in said schedule as therein and against which extended in favor of the people of the State of Michigan, the payment of which lien this court may enforce as a preferred or first claim upon such lands by the sale thereof. Wherefore your partitioner payment

this court may enforce as a preferred or first claim upon such lands by the sale thereof. Wherefore your petitioner prays: a. That within the time provided by law this court may determine and decree that the afore-said taxes, interest, collection fee and charges are unlid and constitute a valid lien upon each of the court may determine and described and charges are said taxes, interest, collection fee and charges are valid and constitute a valid lien upon each of the said several parcels of land described in said schedule as therein extended; the 105 Cart 1 10 1952 0.43 Govt Lot 1 16 1952 18 86 Com at SW cor of NE¼ of SW¼ th E 100 ft th N 400 ft W 100 ft S 100 ft to POB 1952 6.49

b. That within the time provided by law this court make a final decree in favor of the State of Michigan against each parcel of said lands for the payment of the several amounts of taxes, interest, collection fee and expenses, as computed and ex-tended in said schedule against the several parcels of land therein contained;

c. That said decree provide that in default of the payment so ordered of the said several sums the payment so ordered of the said several sums computed and extended against said lands in said schedule, the said several parcels of land, or such interest therein as may be necessary to satisfy the amount decreed against the same, shall severally be sold as the law provides; d. That your petitioner may have such other and further relief in the premises as to this court may seem just and equitable. The payment of Loud, Gay & Co's Second Addition to the Village of Oscoda Entire Blk 3 exc com at the NE cor of Lake St & Pine St th E on Pine St 135 ft to POB th N parallel with Lake St 275 ft th parallel with Pine St 165 ft th S parallel with Lake St 300 ft th E to Lake Huron th. S along shore of Lake Huron to the N line of Mill St Beg S 150 ft from the SW cor of Lot 1 Blk 2 th S

And your petitioner will ever pray, etc.

VICTOR TARGONSKI Auditor General of the State of Michigan, for and in behalf of said State.

Plat of Loud, Gay & Co's Addition to the Village of Oscoda

	Blk		
Lot 8	8	1952	16.39
Lot 6 Lots 9-10	13	1952	3.98
LOIS 9-10	15	1952	26.28

Plat of Loud, Gay & Co's Second Addition

Beg S 150 ft from the SW cor of Lot 1 Blk 2 th S along Lake St 75 ft th E & parallel with Div St 135 ft th N & parallel with Lake St 75 ft th W parallel with Div St to POB

W'ly 144 ft of Blk 7	1952	41.20
Lots 11-12-13-14-15-16-17-18	1952	8.96
8	1952	21.36



THE TAWAS HERALD

		Year
4.7	SS	Wh Delin From
Sile	RE	Deli
E H	5	Fron

Description or Parcel To 05 & Inclusive Dollars Cents AuSABLE TOWNSHIP

AuSABLE TOWNSHIP Map of the Village of Oscoda A par of land beg at the SE cor of Lot 19 th S along W line of State St to the NE cor of Blk 19 Loud, Gay & Co's Add to the Village of Oscoda th W along said N line of E bank of AuSable River th N'ly along river to S line of Blk 19 th E to POB to POB

19 1952 16.39 Map of Pierces Subdivision 1952 23.81 Lot 4 6 Horace D. Stockman's Addition to the Village of AuSable 1952 23.81 Lots 1-2 J

Plat of Whittemore's Addition to the Village of AuSable 1952 13.91 Lots 6-7 31 AuSable Heights 1952 6.49 Lot 179 AuSable Point Beach No. 2 22-123 1952 Lots 121-122-123 195 AuSable Point Beach No. 3 44.04

Lots 38-39-40-41-42-43-44-45-46-49-50-51-52 125.58 1952 Huron Pine Beach 1952 78.43 Lot 13 C Lake Huron Waters

1952 1952 1952 21.32 21.32 N'ly 50 ft of Lot 1 1 Lot 8 Lots 10-11 41.20 3 Plat of Mead's Landing 1952 Lots 1-2-3-4 31.26 51.13 Lot 3

BALDWIN TOWNSHIP
 Town No. 22 North Range No. 8 East

 of SE¼
 15
 40
 1952

 of NW¼
 16
 40
 1952

Town No. 22 North Range No. 8 EastSE¼ of SE¼ 154019526.11NE¼ of NW¼ 164019526.11SW½ of NW¼ of NW¼ exc beg at the NW Seccor, th S 20 rds, th E 26 rds M or L to the cen ofMonument Road, th NW along road 23 rds M or Lto the N Sec line, th W 8 rds 10 ft to POB19181918195212.22SW¼ of SW¼ exc beg on W line 418 ft S of NWcor of sd 40 A, th S along the W line thereof 104.5ft th E parallel to N line209 ft to beg 209 ft to beg 19 1952

16.79 Town No. 22 North Range No. 9 East Com at cor common to lot 11 & 12 of Blk A at its int with Media Via of First Add to Huron Shore Sub, th S 26° 32′ 30″ W 245.10 ft to POB, th S 53° 13′ 30″ E 146.46 ft, th S 36° 46′ 30″ W 50 ft, th N 63° 19′ 30″ W 135.25 ft, th N 26° 32′ 30″ E 74.91 ft to POB to POB

.

to POB 7 1952 10.70 Crescent Beach Subdivision	S'ly of SW intersection of Iosco Co Rd & Wood- land Dr th S 53° W to shore th SE on shore 50 ft th N 53° E to Iosco Co Hwy th NW 50 ft to beg	the SE corner thereof, th N 4 rds, th W 20 rds, th S 4 rds, th E 20 rds to POB 1 1952 3.99	16 1.05 1952 5.70 NE ¹ / ₄ of NW ¹ / ₄ exc 1 A in NE cor & S 17 ¹ / ₂ rds	W ¹ / ₂ of NW ¹ / ₄ of NW ¹ / ₄ 1952 21.03
Blk Lot 7 1952 22.93 Lot 74 1952 22.93	22 1952 27.67 Parcel of land in Govt Lot 4 beg at a pt 153.6 ft S'ly of SW intersection of Iosco Co Rd and Wood-	Part of SW¼ of SW¼ and part of Govt Lot 6 (desc) all the part of the SW¼, Sec 4 lying S &	exc hwy & Cons Power easements 22 30 1952 16.15 Com at SE cor of NE ¹ / ₄ of NW ¹ / ₄ th N 17 ¹ / ₂ rds, W	Alice C. Dimmick's Addition blk W ¹ / ₂ of Block 6 1952 5.17
First Addition to Huron Shore Subdivision Lot 1 D 1952 4.58	land Dr th S 53° W to shore th SE along shore 50 ft th N 53° E to Iosco Co Hwy th NW to ft to beg 22 1952 32.88	W of the N'ly & E'ly line of the former D & M RR R-W 4 1952 26.24 Fr'l N $\frac{1}{2}$ of SW $\frac{1}{4}$ and part of NW $\frac{1}{4}$ of SE $\frac{1}{4}$	80 rds, S 17½ rds, E 80 rds to POB 22 9 1952 7.79 N½ of NW¼ 23 80 1952 47.57	Joseph Dimmick's Addition Lots 8-9 1 1952 59.95 Lot 11 2 1952 8.81
Huron Shore Hills Subdivision Lot 54 & N½ of Lot 55 1952 16.81 Lots 56 & 57 1952 62.71	N ¹ / ₂ of the NW ¹ / ₄ Sec 22 less & exc roads & R-W of D & M 22 1952 16.09	(desc) beg at the W ¹ / ₄ post of Sec 7, th E 160 rds, th S 80 rds, th W 160 rds, th N 80 rds to POB 7 1952 21.30	S ¹ / ₂ of NW ¹ / ₄ 23 80 1952 68.50 N ¹ / ₂ of N ¹ / ₂ of SW ¹ / ₄ 23 40 1952 26.62	Lot 7 3 1952 53.56 Emery Bros. Addition Lot 3 78 1952 21.03
Lot 2 Lot 2 Lubaway's Subdivision	A parcel of land in Govt Lot 4 desc as follows: from W ½ post common to Sec 22 & 27 T24N R9E as located by John Applin Iosco Co Surveyor	Fr'l SW ¹ / ₄ of SW ¹ / ₄ 7 1952 11.40	W 10 rds of E ¹ / ₂ of W ¹ / ₂ of NE ¹ / ₄ of NE ¹ / ₄ 29 5 1952 7.79 E 6 rds of the W 16 rds of E ¹ / ₂ of W ¹ / ₂ of NE ¹ / ₄ of	Lot 7 78 1952 27.52 Newman's Addition E 54 ft of Lot 3 entire Lot 4 & E 120 ft of Lot
Lot 18 3 1952 4.58 Lot 19 3 1952 4.58 Ottawas Beach Subdivision	running N 823 ft th E 177 ft to a concrete monu- ment set on W line of R-W of Co Rd formerly M-72 th N'ly along said W line of said Rd 237.5	Part of S ¹ / ₂ of SW ¹ / ₄ beg at a pt 480 ft E of the SE corner of Sec 14, th N 429 ft, th E 88 ft, th S 429 ft, th W 88 ft to POB (exc) the N 181 ft of said	NE ¹ / ₄ 29 3 1952 5.70 S ¹ / ₂ of SE ¹ / ₄ 30 80 1952 17.31	5 & 6 19 1952 60.06 E 122 ft of Lots 5-6
Lots 28 & 29 & 30 6 1952 62.71 Lots 7 to 15 incl 7 1952 25.98 Lot 27 7 1952 4.58	ft to stake which is POB th W 177.5 ft th N'ly 75 ft parallel to said Co Rd th E 177.5 ft to a stake set on W line of R-W of said Co Rd to POB	desc 14 1952 18.84 Part of the W½ of SE¼ com at the SE corner thereof, th N 40 rds, th W 32 rds, th S 40 rds, th	N¼ of NE¼ 31 80 1952 65.48 S½ of NE¼ 31 80 1952 170.34 NW¼ of SW¼ 34 40 1952 11.97	20 1952 34.03 F. Scheffler & Co's Addition 2 1 1952 79.58
Supervisor's Plat of L. E. Douglas Sunrise Subdivision	22 1952 25.81 Parcel of land in Govt Lot 3 beg at a meander	E 32 rds to POB 14 1952 28.73 Part of Fr'l W ¹ / ₂ of NW ¹ / ₄ com at a pt 25 rds 5 ft	TAWAS TOWNSHIP Town No. 21 North Kange No. 7 East	Fr'l Lots 4 & 5 12 Trustee's Addition 1952 14.50
Lot 9 1952 29.04 BURLEIGH TOWNSHIP 21 North Range No. 5 East	stake on shore of Van Ettan Lake on line between Secs 27 & 28 th E'ly along shore 340.5 ft to POB th S 24° 21' W 115.6 ft S 19° 16' W 65 ft to S line	5 in S of the NW corner of Sec 19, th S 20 rds, th E 8 rds, th N 20 rds, th W 8 rds to POB	Com at int of the E'ly line of US hwy 23 & the E sec line, th S 400 ft, th W to E line of hwy, th E'ly	Lot 5 & N ¹ / ₂ of Lots 3-4 56 1952 34.03 Fr'l Blocks 58 & 59 1952 34.03
SW¼ of SW¼ 10 40 1952 27.77 SE¼ of NE¼ 15 40 1952 50.76 N¼ of NE¼ of SE¼ 40 1952 50.76	of former Van Ettan Dam Rd th N'ly along Rd to Van Ettan Creek to shore of Van Ettan Lake th W'ly along shore to POB except Nicholas	19 1952 16.34 That part of S½ of SW¼ lying E of the former D & M RR R-W (exc) com at the int of N line of	along hwy to POB 2 1.70 1952 64.25 Com at NW cor of E ¹ / ₂ of NE ¹ / ₄ , th E 10 rds, S 16	Lots 1-2-15 64 1952 79.58 Lots 5-6 64 1952 34.03 Lot 5 & W 8 rds of Lot 6
15 20 1952 21.23 N½ of NE¼ of NE¼ 16 20 1952 17.93	Delzingro 27 1952 40.75 A parcel of land in Govt Lot 3 beg on N meander line of Lot 3 21.5 ft E'ly from NW cor of Lot 3 &	said 80 acres with the E line of said D & M RR R-W, th E 363 ft, th S 300 ft, th W to said R-W, th N'ly to POB with easement over 50 ft with	rds, W 10 rds, th N 16 rds to POB 2 1 1952 13.30 W ¹ / ₂ of NE ¹ / ₄ 2 80 1952 243.77	69 1952 47.05 Lot 1 70 1952 99.08
NE¼ of SW¼ 22 40 1952 13.00 N½ of N½ of SE¼ 26 40 1952 30.62	355 ft S'ly on said line of S'ly boundary of Twp Rd th S'ly on meander line 250 ft to N'ly shore of Van Ettan Creek NE'ly along said Creek 49 ft N	strip E of and adjacent to former D & M RR R-W (also exc) com at the SW corner of Sec 23, th N 238 ft, th E 1830 ft, th S 238 ft, th W 1830 ft to	E ^{1/2} of E ^{1/2} of NW ^{1/4} exc 2.52 A D & M & Con- sumers 2 37 1952 210.52 W ^{1/2} of E ^{1/2} of NW ^{1/4} of exc 2.53 A D & M & Con-	CITY OF TAWAS CITY Original Plat The E 35 ft of Lot 5 and the W 22 ft of Lots 6
S½ of NW¼ 27 80 1952 56.72 SW¼ of SW¼ 27 40 1952 38.95 SE¼ of SW¼ 27 40 1952 29.12	to S'ly boundary of Twp Rd 27 1952 17.20 Lot 4 exc E'ly 400 & exc the S 520 ft & exc the	POB 23 1952 50.95 PLAINFIELD TOWNSHIP Town No. 23 North Range No. 6 East	sumers & exc one half acre in NE cor of $W\frac{1}{2}$ of E $\frac{1}{2}$ of NW $\frac{1}{4}$ 2 1952 197.48 SW $\frac{1}{4}$ of NW $\frac{1}{4}$ exc D & M & Consumers	and 7 14 1952 83.00
N ¹ / ₂ of NW ¹ / ₄ 30 80 1952 50.76 NE ¹ / ₄ of SW ¹ / ₄ 33 40 1952 32.70	following: a parcel of land beg at a pt N 8* 15' E 1620 ft from meander post on Sec line between Secs 27 & 34 th N 6° 51' E 100 ft N 87° 30' W to	Part of E½ of Govt Lot 1 com at a pt 2432 ft N of the ¼ post common to Secs 18 and 19, th W 210 ft, th N 208 ft, th E 210 ft, th S 208 ft to POB	2 1952 198.72 NE¼ of SW¼ exc com 19 rds 10 ft S of cen Sec post th S 200 ft, th W 200 ft, th N 200 ft, th E to	Lot 18 27 1952 3.79 Lot 9 32 1952 44.99 Lot 4 36 1952 22.07
N ¹ / ₂ of SE ¹ / ₄ 33 80 1952 45.85 N ¹ / ₂ of NW ¹ / ₄ 34 80 1952 46.86 W ¹ / ₂ of SW ¹ / ₄ 34 80 1952 41.93	US-23 Hwy S 6° 51' W 100 ft S 87° 30' E to POB also exc a parcel of land beg approx marked by	18 1952 6.46 Fr'1 SW¼ 30 150.56 1952 125.07	POB 2 39 1952 198.72 NW ¹ / ₄ of SW ¹ / ₄ 2 40 1952 199.37	Lots 12 & 13 37 1952 6.78 Lot 1 45 1952 34.12 T22N - R7E
Com 2 rds E of the NW cor post, th E 12 rds, th S 24 rds, th W 12 rds, th N 24 rds to POB 35 2 1952 4.79	gas pipe N 8° 15' E 1820 ft from meander post on shore of Lake Huron th S 8° 15' W along meander line 100 ft to POB including all land lying E of	W ¹ / ₂ of SE ¹ / ₄ 30 80 1952 26.24 NW ¹ / ₄ of NE ¹ / ₄ 31 40 1952 13.90 Fr'l N ¹ / ₂ of NW ¹ / ₄ 1 10 1952 13.90	$E\frac{1}{2}$ of NW ¹ / ₄ exc com 33 ft S and 33 ft W of the NE cor, th W 10 rds, th S 16 rds, th E 10 rds, th N 16 rds to POB & exc com 33 ft S and 12 rds W of	A parcel in Govt Lot 4 Sec 36 T22N-R7E com at a pt which is 801.9 ft E of NW cor of sd lot 4 th S 47° 45′ E 682 ft to US-23 Hwy th SW'ly along
GRANT TOWNSHIP Town No. 22 North Range No. 6 East SW ¹ / ₄ of SW ¹ / ₄ 1 40 1952 10.93	parcel to shore line & exc a parcel comm at the meander post on the N line of Lot 4 on the shore of Lake Huron th S along meander line to a pt N	31 1952 26.24 Island in Little Island Lake 35 1952 8.96	the NE cor, th W 16 rds, th S 10 rds, th E 16 rds, th N 10 rds to POB & exc com 33 ft S and 28 rds W of the NE cor, th W 10 rds, th S 16 rds, th E 10	Hwy 140 ft th N 64° 35' W 604 ft to beg 36 1952 55.43 A parcel in Govt Lot 4 Sec 36 T22N-R7E com at
E ¹ / ₂ of SE ¹ / ₄ 1 80 1952 20.33 SW ¹ / ₄ of SE ¹ / ₄ 1 40 1952 10.93 The W 300 ft of Gov't Lot 6 A F Cawin's Sub &	8° 15' E 2620 ft from meander post on shore of Lake Huron between Secs 27 & 34 th N 87° 30 ft W to the E'ly line of US-23 th N'ly along Hwy	PLAINFIELD TOWNSHIP Town No. 24 North Range No. 5 East NE ¹ / ₄ of SW ¹ / ₄ 3 40 1952 26.24	rds, th N 16 rds to POB & exc com 33 ft S and 48 rds W of the NE cor, th W along the road 10 rds, th S 16 rds, th E 10 rds, th N 16 rds to POB &	a pt 801.9 ft E and S 64° 35' E 604 ft to US-23 Hwy and 300 ft SW'ly along Hwy from the NW cor of Govt Lot 4 th NW to a pt 801.9 ft E and 159
A F Cawins No. 1 & A F Cawins Replat of Sub No 1 2 1952 6.21	line to N line of lot 4 th E along N line to POB 27 1952 20.93 Parcel of land in Govt Lot 4 beg at a pt N 8° 15'	Part of Govt Lot 5 and part of Lot 15 Block C Jose Lake Resort as Recorded com on E'ly line of Lot 15 Block C 50 ft NE'ly from the S'ly corner	exc com 33 ft S and 58 rds W of the NE cor, th W along the road 10 rds, th S 16 rds, th E 10 rds, th N 16 rds to POB 3 1952 18.05	It S of NW cor of sd lot th S 50 ft th SE'ly to US-23 Hwy to a pt 75 ft SW from beg th NE'ly to
Part of SW¼ of NW¼ com 21 rds W of SE cor, th W 16 rds, N 9 rds, E 16 rds, S 9 rds to POB	E 920 ft from meander post on Sec line of Secs 27 & 34 th N 8° 15' E 200 ft th N 87° 30' W 400 ft th S 6° 51' W 200 ft th S 87° 30' E to POB	thereof, th NE'ly 50 ft, th NW'ly parallel with S'ly line of Lot 15 to shore of Jose Lake, th S'ly along shore a sufficient distance to make a 50 ft	NE¼ of SW¼ exc D & M & Consumers 3 35.18 1952 10.93 S½ of NW¼ of SE¼	beg 36 1952 60.80 T22N - R8E Com at the NW cor of Sec 30 T22N-R8E th S 412.5
9 .9 1952 3.88 Com 500 ft S of NE cor of SE¼, th S 200 ft, W 80 rds, N 200 ft, E 80 rds to POB	A parcel of land in Govt Lot 2 beg on the shore	lot, th SE'ly to POB 9 1952 6.46	3 20 1952 8.57 SE¼ of NE¼ 4 40 1952 12.11	ft E 264 ft N 412.5 ft W 264 ft to POB except M-55 R-W 30 1952 31.21 Brown's Addition
10 1952 10.91 Com 1200 ft W of NE cor of SE¼, th W 120 ft, S 300 ft, E 120 ft, N 300 ft to POB	of Van Ettan Lake 250 ft S'ly from SE cor of Govt Lot 5 Sec 21 th W'ly 250 ft S'ly 50 ft S'ly 250 ft N'ly 50 ft to POB	Part of Fr'l SW¼ of SW¼ com at a pt 332 ft E and 290 ft N of the SW corner thereof, th S 40 ft, th N 10 ft, th E 45 ft, th N 228 ft, th W 85 ft, th S	NE¼ of SE¼ 4 40 1952 10.93 TAWAS TOWNSHIP Town No. 22 North Range No. 7 East	Lots 1-2 1952 159.44 Lot 3 1952 17.31 Lot 4 1952 17.31
10 1952 15.61 Com 400 ft S & 1160 ft W of NE cor of SE ¹ / ₄ , th N 75 ft, W 140 ft, S 75 ft, E 140 ft to POB	28 1952 11.96 Parcel of land in NW¼ of SE¼ beg 33 rds W of NE cor of said ¼ S 14 rds 12 ft E 12 rds to Hwy	238 ft to POB 18 1952 3.99 Part of N ^{1/2} of Fr'1 SW ^{1/4} of NW ^{1/4} com at the NW corner thereof, th E 200 ft th S 100 ft, th W 200 ft,	W ¹ / ₂ of W ¹ / ₂ of E ¹ / ₂ of SW ¹ / ₄ 14 20 1952 24.95	Lot 9 1952 17.32 First Addition to the Elms Lot 20 1952 44.49
10 1952 6.17 Com 24 rds S of NW Sec cor, th S 8 rds, E 20 rds, N 8 rds, W 20 rds to POB	M-171 S'ly along Hwy 7 rds W 30 rds N 21 rds 12 ft E 16 rds to POB 28 1952 18.55	th N 100 ft to POB 19 1952 16.34 Part of Govt Lot 2 com on the S line 21 rds W of	W ¹ / ₂ of NE ¹ / ₄ 22 80 1952 107.10 S ¹ / ₂ of NW ¹ / ₄ of NW ¹ / ₄ 22 20 1952 9.19	Lot 36 1952 55.36 Lot 37 1952 44.67 Lot 41 1952 55.36
15 1952 9.73 SE¼ of NW¼ 15 40 1952 10.91 Com 23 rds S of NE cor of SE¼ of SE¼, th S 10	Parcel of land in NW ¹ / ₄ of SE ¹ / ₄ beg 7 rds 6 ft S of NE cor of said ¹ / ₄ W 22 rds N 7 rds 6 ft W 11 rds S 14 rds 12 ft E 33 rds N 7 rds 6 ft to POB exc	its intersection with the W'ly bank of the S Branch River, th N'ly to a pt on the S'ly shore of River 125 ft W'ly along said shore from a pt due	S ¹ / ₂ of NW ¹ / ₄ 22 80 1952 43.93 Com at cen post of Sec, th NW to N 8th post, th 80 rds, W to Sec cor, th SE to POB 40 A M or L	Ferguson's Addition blk Lots 4-5-6 & E 34 ft of Lot 7
rds, W 25 rds, N 10 rds, E 25 rds to POB 15 1 1952 3.88 Com 260 ft N & 33 ft W of SE Sec cor, th W 100	Hwy easement 28 1952 20.93 Parcel of land in NW¼ of SE¼ beg at a pt 17 rds & 12.5 ft S of NE cor of said ¼ th W 17 rds 13 ft	N of beg, th SE'ly along shore to thread of S Branch River, th along River to S line of Sec 19, th W 21 rds to POB less & exc that part lying N	exc com at Sec cen, th NW 20 ft to POB, th along Plank Road NW 495 ft, NE at rt ang 215 ft, SE	City of Tawas City 6.74
ft, N 50 ft, E 100 ft, S 50 ft to POB 19 1952 13.26 Com 16 rds N & 919 ft W of E $\frac{1}{4}$ post, th W 183.8	to E side of M-171 th S'ly on E side of said hwy 7 rds $9\frac{1}{2}$ ft th E to Sec line th N on E side of said	of Wickert Road 19 1952 6.46 The NW¼ of NE¼ of SE¼ of NE¼ 23 1952 18.84	522 ft to POB 23 38.78 1952 57.05 NW¼ of NE¼ 24 40 1952 56.16 Beg S 0° 45' E 20 ft from NE cor of SE¼ of NW¼,	P. Hazen's Addition Lots 5-6 8 1952 4.50 John W. King's First Addition
ft, N 14 rds, E 183.8 ft, S 14 rds to POB 20 1952 5.02	Parcel of land in NW¼ of SE¼ beg at a pt on W line of said ¼ 399 ft N of SW cor th N 80 ft E 300	The SW¼ of NE¼ of SE¼ of NE¼ 23 1952 6.46	th N 89° 15' W 1196.7 ft to NE'ly line of hwy, S 44° E 106.4 ft to POB, S 44° E 66 ft of sd 40 Å N on sd E line to pt N 54° 30' E of POB, S 54° 30' W	The W 47 ft of Lot 3 and the E 8 ft of Lot 4 and a parcel in Lot 5 desc as com 13 ft W of the SE cor of Lot 3 th S 8 ft th W 55 ft th N 8 ft th E 55 ft
Com at cen of SE ¹ / ₄ , th N 13 rds, E 13 rds, S 13 rds, W 13 rds to POB 20 1952 8.57	ft S 80 ft th W 300 ft to POB 28 Village of Oscoda 1952 11.22	The W ¹ / ₂ of NE ¹ / ₄ of NW ¹ / ₄ of SE ¹ / ₄ of NE ¹ / ₄ NE ¹ / ₄ NE ¹ / ₄ SE ¹ / ₄ <	to POB 25 1952 6.22 Part of NE ^{$\frac{1}{4}$} of NE ^{$\frac{1}{4}$} com at the SE cor, th W 16 rds, th N 20 rds, th E 16 rds, th S 20 rds to POB	A parcel in Lot 5 desc as com 8 ft S of the SW cor of Lot 4 th E 133 ft th S 65 ft th W 133 ft th N 85
$ \begin{array}{c ccccccccccccccccccccccccccccccccccc$	Blk Lot 3 2 1952 16.06 A parcel of land beg at NE cor of Lot 4 Blk 2 th	NE ¹ / ₄ of NW ¹ / ₄ of SW ¹ / ₄ of NE ¹ / ₄ 23 1952 6.46 1952 6.46	$\begin{array}{cccccccccccccccccccccccccccccccccccc$	John W. King's Third Addition Lot 29 and part of Lot 28 deep as com at a pt on
of the SE cor, th N 40 ft, th W to thread of river, th S'ly to a pt due W of beg, th E to POB 33 1952 13.26	E to shore of Lake Huron S'ly along said shore to intersection of shore of Lake Huron and S line of Blk 2 extended to intersection shore th W to SE	Part of $W_{1/2}$ of SE ¹ / ₄ com at a pt on S line of Hwy M-65 877 ft W of its inter with the E line of said 80 acres, th W 120 ft, th S 300 ft, th E 120 ft, th N	W ¹ / ₂ of E ¹ / ₂ of SE ¹ / ₄ exc 1 72-100 A deeded to D & M RR Co & Eastern Power Co 35 38.28 1952 62.25	W side of Hwy US-23 18 ft SW from NE cor of Lot 28 th W'ly to Tawas River th S'ly along river 35 ft to S'ly line of Lot 28 th E'ly along said line
A. F. Cowan Subdivision Lot 5 A 1952 22.68 Lot 5 B 1952 3.88	cor of Lot 3 Blk 2 th N along E line of Lots 3 and 4 Blk 2 to POB 2 1952 79.20 Lots 2-3 4 1952 74.35	300 ft to POB 23 1952 26.24 Part of NE ^{$\frac{1}{4}$} of NW ^{$\frac{1}{4}$} com at a pt 120 ft E and 233 ft S of the NW corner thereof, th S 200 ft, th	- Tawas Heights Subdivision Blk	to Hwy US-23 th NE'ly along W side of Hwy 44 ft to beg Porterfield's Addition
Lot 6 B 1952 3.88 Lot 2 D 1952 3.88 A. F. Cowan's Subdivision No. 1	Lot 3 6 1952 54.92 N ¹ / ₂ of N ¹ / ₂ of Lot 1 7 1952 45.22	E 120 ft, th N 200 ft, th W 120 ft to POB 26 PLAINFIELD TOWNSHIP 6.46	Lots 2 & 3 Lot 20 and E ¹ / ₂ of Lot 21 1952 44.49	Lot 13 2 1952 54.06 Lot 53 8 1952 6.78
Lot, 9 E 1952 3.88 Crystalia Beach Plat	N 1-3 of Lot 2 7 1952 6.36 N 40 ft of E ¹ / ₂ of Lot 3	Town No. 24 North Range No. 5 East Part of NE¼ of NW¼ com at a pt 240 ft E of the NW corner thereof, th S 433 ft, th E 240 ft, th N	WILBER TOWNSHIP Town No. 23 North Range No. 7 East	Lots 10-71-78 10 1952 38.29 F. Sheffler & Co's Addition Lot 3 1 1952 4.17 Lots 2-3 6 1052 77
Lots 71-72 1952 5.02 Lots 81-82-83-84 1952 6.21	Lot 9 10 1952 45.22 OSCODA TOWNSHIP	433 ft, th W 240 ft to POB 26 1952 21.30	Beg at NW cor of SW¼ of SW¼, Sec 5 T23N R7E, running thence E'ly parallel to the S line of said	NE'ly ½ of Lot 7 & Entire Lot 6 1952 6.78 13 1052 00 00 00
Eagle Park Subdivision Lot 118 1952 3.88 S½ of Lot 127 & S½ of Lot 128 1952 3.88	Village of Oscoda Lot 7 Blk 12 except a parcel of land in Lot 7 beg at a pt 37 ft S of NW cor of said Lot th E'ly 102	Chain Lakes Health Resort Lot 1 2 1952 21.30 Lot 5 7 1952 6.46	Sec 5 528 ft, thence S'ly parallel to the W Sec line of said Sec 5 165 ft, thence W'ly parallel to said Sec line 528 ft to the W line of said Sec 5, th	Lots 3 and portion of Lot 7 Block 12 Wheelers Second Addition to square out said lot 3 to full lot front 60 ft on Lake St and ext 120 ft deep NW'ly
Lot 169 1952 3.88 Lot 224 1952 3.88 Lot 232 1952 3.88	ft S 23.75 ft th W 102 ft th N 23.75 ft to POB and the E 30 ft of said Lot 7 together with any other title or interest in said Blk 12 in addition thereto	Lot 6 7 1952 6.46 Lot 7 7 1952 6.46 First Addition to Flint Police Club Subdivision	N'ly 165 ft to the POB 5 2 1952 52.47	Lot 3 16 1952 43.54 Lot 6 22 54.06
Lot 258 Lot 260 Inter Lakes Resort Subdivision	A parcel of land in Blk 16 beg at a pt on W line of State St- US Hwy 23 347 ft N from SE cor of	Lot 21 1952 11.40 Iosco Heights Subdivision Lots 6-7-8 1 1952 11.40	S ¹ / ₂ of NW ¹ / ₄ less a strip of land 66 ft in width extending 33 ft in width of a center as staked on the ground. Beg on N boundary of SE ¹ / ₄ of NW ¹ / ₄	Wheeler's Second Addition Lot 6 9 1952 4.17 Lot 6 9 1952 12.93
Lot 1 2 1952 13.26 Palm Beach Subdivision Lot 6 3 1952 3.88	said Blk th W 262 ft th S 47 ft th W'ly to a pt on W line of Pearl St if extended N 255 ft th E'ly and N'ly along the old channel of AuSable River now	Lots 1-2 4 1952 6.46 Lot 5 11 1952 3.99 Kokosing Subdivision	Sec 13 T23N R7E, at a pt 66 ft W of NE cor of S ¹ / ₂ of NW ¹ / ₄ of Sec 13 T23N R7E 16 ft W of center of Sec 13 13 78.30 1952 28.68	Fr Lot 4 in Sheffler's Add 14 1952 75.08
Lot 0 3 1952 3.88 Lot 14 3 1952 3.88 Sand Lake Heights Plat Lot 52 1952 13.26	called the Bayou to a pt due W of a pt or W line of State St 85 ft N th S to POB 16 1952 224.82	Lot 432 1952 3.99 Supervisor's Plat of Long Lake Village	NE¼ of NW¼ less N½ of SW¼ of NE¼ of NW¼ except the W 20 ft thereof and the S 10 ft thereof to be used in common with adjoining land owners	CITY OF WHITTEMORE Town No. 21 North Range No. 5 East Com at SE cor of NEW of SEV
Lot 134 1952 3.88 Sand Lake Resort	Lot 1 23 1952 122.90 Lot 2 23 1952 16.09	Lot 3 (exc) SW 40 ft 1 1952 50.95	for easement also except SW¼ of S½ of NE¼ of NW¼ Sec 32 T23N R7E except the N 10 ft thereof also except NE¼ of S½ of NE¼ of NW¼ also	Com at SE cor of NE¼ of SE¼ of Sec 3, th W 16 rds, th N 30 rds, th E 16 rds, th S 30 rds to POB 3 3 1952 44.16
Lot 7 8 1952 3.88 Lot 7 13 1952 3.88 Part of Out Lot 2 com at NE cor, th W 100 ft, S 50	S 45 ft of Lot 12 23 Daley's Addition to the Village of Oscoda Lots 2-3 1952 11.22 1952 11.22 1952 11.22 1952 11.22 1952 11.22	Lot 6 2 1952 60.82 Part of Out Lot E beg at the NE'ly corner of Out Lot E, th S 60 ft, th W 60 ft, th N 120 ft, to S line	except SE ¹ / ₄ of S ¹ / ₂ of NE ¹ / ₄ of NW ¹ / ₄ 32 1952 11.32 NE ¹ / ₄ of SW ¹ / ₄ 36 40 1952 14.15	Bullock & Horr's Plat of Original Plat
ft, E 100 ft, N 50 ft to POB 1952 3.88	Lot 13 1952 6.36 Lot 22 1952 6.36	of Main St, th SE to POB 1952 16.34	W ¹ / ₂ of SW ¹ / ₄ 36 80 1952 11.63	Robert G. Allen's Addition 1952 38.05 Lots 1-2-10 I 1952 13.69

Total of Taxes s for Interest and ich Charges Due In Said Years nquent Description or Parcel

Which Interest and Delinquent Charges Due TOM From To In Said Years of b & Inclusive Dollars Cents OSCODA TOWNSHIP Town No. 24 North Range No. 7 East N½ of NE¼ 15 1952 20.93 S 80 ft of N 750 ft of E 80 ft of NE¼ of NE¼ 20 1952 11.22 ON NE¼ of NE¼ 01 1952 11.22 20 S 110 ft of N 1040 ft of E 80 ft NE¹/₄ of NE¹/₄ 1952 11.22

Years for Total of Taxes Which Interest and

S1/2 of NE1/4 of NE1/4 1952 8.83 24 20 OSCODA TOWNSHIP

 Town No. 24 North Range No. 8 East

 NW ¼ of NE¼ Sec 2 T24N R7E less parcel beg 80

 rds W of Sec cor of Secs 35 & 36 T25N R8E 1 & 2

 Secs T24N R8E th S 20 rds W 40 rds N 20 rds to

 POB
 2

 2
 35

 1952
 16.09
 A parcel of land in NW¹/4 of NW¹/4 beg at a pt on N line of Sec 2 36 rds E of NW cor th E 8 rds S 20 rds W 8 rds N 20 rds to POB 1952 6.36 2

 2
 1952
 0.30

 A parcel of land in NW¼ of NW¼ beg at a pt 44
 rds E of NE cor th W 24 rds S 20 rds E 24 rds N

 20 rds to POB
 2
 2

 S½ of NE¼
 19
 1952
 20.93

 1952
 11.22

 1952
 20.93
 S¹/₂ of NE¹/₄ 19 NE¹/₄ of NW¹/₄ & NW¹/₄ of NE¹/₄ NW¹/₄ of NW¹/₄ 19 NE¹/₄ of SW¹/₄ 19 1952 45.22 1952 11.22 11.22 1952 Town No. 24 North Range No. 9 East

Parcel of land in Govt Lot 3 beg at a pt on shore of Van Ettan Lake 10 ft N of SE cor th W 250 ft th N 14° W 150 ft th E 250 ft to shore th S'ly along shore 150 ft more or less to POB 7 1952 27.67 S 200 ft of N 2120 ft of Govt Lot 1 lying E of line 200 ft W of & adjacent to US-23 Hwy with excep-tions for easements to US-23 & to Consumers Power Co 11 1052 50.05

Power Co 11 1952 50.05 Parcel of land in Govt Lot 1 beg at a pt on gravel rd 1850 ft N'ly from intersection of E line of said Lot & E & W ¼ line of Sec 16 th N'ly along rd 75 ft E'ly at rt angles 250 ft SE'ly at rt angles 75 ft W'ly 250 ft to POB 1952 32.88 16

 16
 1952
 32.88

 A parcel of land in the NE fr'l ¼ beg at a pt S
 401 ft W 312 ft & S 48° E 50 ft from NE cor of said ¼ th S 40° W 250 ft S 48° E 50 ft N 40° E 250 ft N 48° W 50 ft to POB

 1952 30.29

17

 17
 1952
 30.29

 A parcel of land in the NE fr'l ¼ beg at a pt S

 401 ft W 312 ft & S 48° E 100 ft from NE cor of

 said ¼ th S 40° W 250 ft S 48° E 50 ft N 40° E

 250 ft N 48° W 50 ft to POB

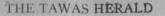
NE¹/₄ of NW¹/₄ 22 1952 11.22 A parcel of land in Govt Lot 4 beg at a pt 50 ft S'ly of SW intersection of Iosco Co Rd & Wood-land Dr th S 53° W to shore th SE or shore 50 ft

Years for Which Delinquent From To Dollars Cents Description or Parcel OSCODA TOWNSHIP Gratwick, Smith & Fryers Addition to the Village of Oscoda Lot 5 25 1952 88.90 Gratwick, Smith & Fryers Second Addition to the Village of Oscoda Lots 15 to 24 incl. 2 1952 25.81 Lot 27 2 1952 3.97 A parcel of land in Govt Lot 3 beg at SW cor of Lot 25 Blk 2 th W 360 ft to the line between Secs 3-4 th S 3° th S 59° E 294 ft th S 87° E 114 ft th N 3° E to POB exc a parcel beg at intersection of N'ly line of Adams Ave with N line of Govt Lot 3 th N 165 ft th E 145 ft th S parallel with W line of Lot 3 to N'ly line of Adams Ave th W'ly to POB 1952 11.22 Oscoda Boom Co's Division of the Village of Oscoda N 45½ ft of Lot 8 19 1952 Pack, Woods & Co's Addition to the 98.59 Village of Oscoda Lots 25 to 37 incl. exc US-23 R-W 1952 8.47 Lots 67 to 69 incl. exc US-23 Hwy R-W across Lots 67 to 77 incl. 1 1952 6.35 Peter C. Dodenhoff's Subdivision No. 1 Lots 5-6 W of Aux. Lot Line 1952 20.93 Foote Sight Subdivision Lot 18 1952 16.09 Oscoda Beach Lot 160 Lot 205 1952 1952 6.36 6.36 Sid Town Subdivision Lots 11-12 1952 30.65 3.96 Lot 5 1952 S 43 ft of N 140 ft of E 100 ft of Out Lot 4 6.36 1952 S 50 ft of N 340 ft of E 100 ft of Out Lot 4 & 5 6.36 1952 Supervisor's Plat No. 1 Lots 15-16 1952 18.55 Tate's Pinecrest 1952 6.36 Lot 95 Van Ettan Lake East Shores Lot 28 exc the S 56 ft 4.16 1952 Wakefield Park Lot 17 1952 6.36 Lot 18 Lots 20-21 1952 1952 18.45 6.36 Lot 40 6.36 1952 PLAINFIELD TOWNSHIP Town No. 23 North Range No. 5 East Part of Fr'l NE¼ of NE¼ beg at a pt 60 rds N of the SE corner thereof, th N 4 rds, th W 20 rds, th

Years for WhichTotal of TaxesUVWhichInterest andDescriptionUDelinquentCharges DueOr ParcelVVInclusiveDollarsCents	Years for Total of Taxes Which Interest and Description To In Said Years or Parcel 0 5 V Inclusive Dollars Cents
PLAINFIELD TOWNSHIP Sabin's Little Island Lake Subdivision Lots 4-5 1952 26.24	WILBER TOWNSHIP Town No. 23 North Range No. 8 East NW ¹ /4 of NW ¹ /4 8 40 1952 10.01 W ¹ /2 of NW ¹ /4 20 80 1952 83.03
Lot 53 1952 3.99 Supervisor's Plat of Timbered Shores 1 1952 6.46 Lot 50 1 1952 6.46 Lot 34 2 1952 5.25	In S½ of NE¼ a parcel beg at a pt of intersection of the E line of the hwy known as Old US-23 with the S line of said S½ of NE¼ thence E 8
H. E. Nunn's Plat of the Village of Hale Lots $5-6$ 3 1952 5.25 Part of Out Lot 1 com at a pt 699 ft E and S 1° 45' W 565 ft from SE corner common to Secs 14- 15-22-23, th S 100 ft, th E 60 ft, th N 100 ft, th W 60 ft to POB 1952 3.99	rds then N 10 rds W 8 rds then S along highway 10 rds to POB 31 .50 1952 2.78 SW¼ of SW¼ 32 40 1952 11.63 S½ of NE¼ 32 80 1952 11.63 Big Island Lake Subdivision Blk.
RENO TOWNSHIP Town No. 22 North Range No. 5 East	Lot 57 1952 3.47 Lots 116 and 117 1952 5.46 Monument Road Subdivision
N ¹ / ₂ of NE ¹ / ₄ 14 80 1952 40.22 W ¹ / ₂ of NW ¹ / ₄ exc a par 13 ¹ / ₂ rds N & S & 12 rds E & W in the SW cor	Lot 22 1952 3.21 Van Natter's Subdivision Lot 2 1 1952 3.47
29 79 1952 46.51 S ¹ / ₂ of SW ¹ / ₄ of SE ¹ / ₄ 33 20 1952 4.81	W. G. Van Natter's Subdivision Lot 3 1 1952 3.47
W ¹ / ₂ of NE ¹ / ₄ 34 80 1952 19.19 SHERMAN TOWNSHIP	CITY OF EAST TAWAS Assessor's Plat of Original Plat of Block 5 Lot 7 5 1952 259.22
Town No. 21 North Range No. 6 East	Original Plat Lots 8-9-10 12 1952 30.74
$\begin{array}{c} \text{Beg 408 ft N of SW Sec cor th E 132 ft, S 132 ft E} \\ 198 \text{ ft N 314 ft, W 330 ft, S 182 ft to POB} \\ & 4 \\ \text{Com 227 ft N of SW Sec cor th N 140 ft E 132 ft, S} \end{array}$	Lots 8-9-10 12 1952 30.74 Lot 10 and all that part of Lot 11 Block 15 de- scribed as follows: Com at a pt on E side of Lot 11, 9 ft S of NE cor thereof thence N'ly to NE cor thence W'ly to NW cor thence S'ly on W line
140 ft, W 132 ft to POB 4 1952 7.79 Beg 674 ft E & 90 ft N of SW Sec cor th N 74 ft, W	of Lot 11, 10 ft thence E'ly to POB 15 1952 27.99 W 35 ft of Lot 3 27 1952 237.82
66 ft, S 74 ft, E 66 ft to POB 4 1952 9.86 Com 608 ft E of SW Sec cor th E 66 ft, N 90 ft, W	W ¹ / ₂ of Lots 5-6 31 1952 99.08 E ¹ / ₂ of Lots 7-8 33 1952 40.54 Lot 4 35 1952 8.02
66 ft, S 90 ft to POB 4 1952 9.86 S 525 ft of E 50 ft of W 724 ft	Lot 12 38 1952 52.66 Lot 9 40 1952 99.08 Lot 10 40 1952 99.08
4 1952 5.70 Beg 740 ft E of SW Sec cor th N 210 ft, W 16 ft, S 210 ft, E 16 ft to POB	E ¹ / ₂ of Lots 1-2 and W ¹ / ₄ of Lots 11-12 40 1952 53.56 Lot 5 41 1952 160.34
4 1952 18.26 N 66 ft of S 276 ft of E 352 ft of W 1302 ft	E½ of Lots 11 & 12 41 1952 47.05 Lot 7 43 1952 229.19
4 1952 5.70 S 60 ft of N 922½ ft of W 120 ft of E 153 ft of SE¼ of SE¼	T22N - R8E Sec. NW¼ of SW¼ of NE¼ Sec. 20 exc S 338 ft there-
$\begin{array}{cccccccccccccccccccccccccccccccccccc$	of and reserving 2 rds which grantor combines with 2 rds W of NE ¹ / ₄ of SW ¹ / ₄ 20 1952 34.03
NE ¹ / ₄ of NE ¹ / ₄ exc D & M R-W 10 36 1952 22.45	E ¹ / ₂ of W ¹ / ₂ of SE ¹ / ₄ of NE ¹ / ₄ 20 1952 34.03
Com 150 ft N of SW cor of NW¼ of NW¼ th N 200 ft E 230 ft, S 200 ft, W 230 ft to POB	E ¹ / ₂ of SE ¹ / ₄ of NE ¹ / ₄ 20 1952 21.03
16 1.05 1952 5.70 NE¼ of NW¼ exc 1 A in NE cor & S 17½ rds exc hwy & Cons Power easements	W ¹ / ₂ of NW ¹ / ₄ 0f NW ¹ / ₄ 21 1952 21.03 Alice C. Dimmick's Addition
22 30 1952 16.15	blk
Com at SE cor of NE ¹ / ₄ of NW ¹ / ₄ th N 17 ¹ / ₂ rds, W 80 rds, S 17 ¹ / ₂ rds, E 80 rds to POB 22 9 1952 7.79	W½ of Block 6 1952 5.17 Joseph Dimmick's Addition Lots 8-9 1 1952 59.95
$\begin{array}{cccccccccccccccccccccccccccccccccccc$	Lot 11 2 1952 8.81 Lot 7 3 1952 53.56 Emery Bros. Addition
$\begin{array}{cccccccccccccccccccccccccccccccccccc$	Lot 3 78 1952 21.03 Lot 7 78 1952 27.52 Newman's Addition
E 6 rds of the W 16 rds of E ^{$1/2$} of W ^{$1/2$} of NE ^{$1/4$} of NE ^{$1/4$} 29 3 1952 5.70 S ^{$1/2$} of SE ^{$1/4$} 30 80 1952 17.31	E 54 ft of Lot 3 entire Lot 4 & E 120 ft of Lot 5 & 6 19 1952 60.06 E 122 ft of Lots 5-6
N ¹ / ₂ of NE ¹ / ₄ 31 80 1952 65.48 S ¹ / ₂ of NE ¹ / ₄ 31 80 1952 170.34	20 1952 34.03 F. Scheffler & Co's Addition
NW 1/4 of SW 1/4 34 40 1952 11.97	Lot 2 1 1952 79.58
TAWAS TOWNSHIP Town No. 21 North Hange No. 7 East	Fr'l Lots 4 & 5 12 Trustee's Addition 1952 14.50
Com at int of the E'ly line of US hwy 23 & the E sec line, th S 400 ft, th W to E line of hwy, th E'ly	Lot 5 & N ¹ / ₂ of Lots 3-4 56 1952 34.03 Fr'l Blocks 58 & 59 1952 34.03
along hwy to POB 2 1.70 1952 64.25 Com at NW cor of E ¹ / ₂ of NE ¹ / ₄ , th E 10 rds, S 16 rds, W 10 rds, th N 16 rds to POB	Lots 1-2-15 64 1952 79.58 Lots 5-6 64 1952 34.03 Lot 5 & W 8 rds of Lot 6
2 1 1952 13.30 W ¹ / ₂ of NE ¹ / ₄ 2 80 1952 243.77	69 1952 47.05 Lot 1 70 1952 99.08

47.05 99.08 CITY OF TAWAS CITY Original Plat f Lot 5 and the W 22 ft of Lots 6

of Taxes





CLASSIFIED ADVERTISING _ RATES

10 cents per line (five words or fraction thereof) minimum 30 cents Bold face type, 15 cents per line Cards of Thanks, In Memoriam and Reader-10 cents per

line. Minimum 75c. FOR SALE--Misc.

Cabins, 2644 US-23. Phone 636-J2 7-2p

 7-2p
 Party caucuses in Plainfield

 SALE—Davenport and hing chair, also small
 Township will be held at the township hall as follows:
 FOR TOR Shift chair, also small Republican cauc dining table and four chairs. Friday, March 11. Democratic cauc

JEWELRY- \$1.00 Saturday, March 12. COSTUME Ouellette's Jewelry, East Ta-25tfb was.

House Wanted

WANTED to RENT or LEASE-3 bedroom house in or near the Tawases. Phone 641 or 948-W3.

Bake Sale

BAKE SALE-At Groff's Market February 26, by the Reorganized Latter Day Saints Department of Women, starting at 10:00 a.m. 8-1-b

FOR RENI

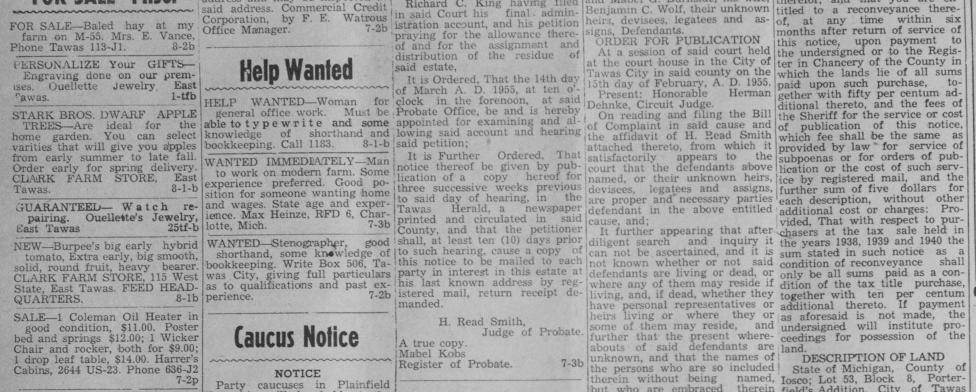
FOR RENT-3 room apartment, furnished, strictly modern, heated. Call evenings, phone 1175. De

8-tfb

Auction Calendar

NOTICE OF PUBLIC SALESTATE OF MICHIGANDIATE OF MICHIGANNotice is hereby given that on
the 28th day of February, 1955,
signed will sell at public sale to
the highest bidder for cash, one
1950 Ford 2-door, serial No. HO-
DA-189262 at Orville Leslie and
Sons, Tawas City, Michigan. Said
motor vehicle is stored at saidSTATE OF MICHIGANIn the Circuit Cou
County, on
1955.
Present, Honorable H. Read
Smith, Judge of Probate.Notice is hereby given that on
the 28th day of February, 1955.
Present, Honorable H. Read
Sons, Tawas City, Michigan. Said
motor vehicle is stored at saidIn the Matter of the Estate of
Unit the Difference for Cash, one
Present, Honorable H. Read
Smith, Judge of Probate.In the Matter of the Estate of
William S. Fotomic NOTICE OF PUBLIC SALE

Legal Notices



8-2-b

A caucus for the purpose of nominating candidates for the Peoples Ticket of Alabaster Township, will be held at the Alabaster Township Hall, March

Henry Oates, supervisor Alabaster Township 8-2-b



NOTICE

8 at 8:00 p. m

STATE OF MICHIGAN STATE OF MICHIGAN In the Circuit Court for the To the Owner or Owners of IN CHANCERY

rger and El-his wife, TAKE NOTICE: That sale has been lawfully made of the fol-lowing described land for un-Jesse L. Shellenbarger and El-

Fotheringham, undersigned has title thereto Sons, Tawas City, Michigan. Said motor vehicle is stored at said address and may be inspected at said address. Commercial Credit Corporation, by F. E. Watrous Office Manager. 7-2b

NOTICEParty caucuses in Plainfield
Township will be held at the
township hall as follows:
Republican caucus at 2:00 p. m.,
Friday, March 12.
Dennis Chrivia,
Township Clerk.STATE OF MICHIGAN
At a session of said Court, held
at the Probate Office in the City
of Tawas City, in said County, on
the 10th day of February A. D.
1955.unknown, and that the names of
the persons who are so included
therein without being named,
under the title of unknown heirs,
common of H. Read Smith
attorney for plaintiffs, it is OR-
DERED that said defendants and
Smith, Judge of Probate.Township Clerk.

Present, Honorable H. Read Smith, Judge of Probate. In the Matter of the Estate of Walter M. Taylor, Deceased. Carl B. Babcock, having filed Walter M. Taylor, Deceased. Carl B. Babcock having filed in said Court his final admin-istration account, and his petition praying for the allowance there-of and for the assignment and distribution of the residue of said estate, signs.

said estate, It is Ordered, That the 21st day of March A. D. 1955, at ten o'-clock in the forenoon, at said Pro-bate Office, be and is hereby ap-pointed for examining and al-kowing said account and hearing lowing said account and hearing within twenty days plain-tiffs cause a copy of this ORDER hereby ap-to be published in the Tawas said netition. Hamilton, holder of record of all undischarged recorded liens. After careful inquiry the sheriff of Iosco County was unable to ascertain the whereabouts of Herald, a newspaper printed, published and circulated in said and James Hamilton and Anna E. Hamilton, holder of record of all



NATIONAL CITY-3 Bedroom Home and 2 Acres. New foundation, new chimney, new siding, new roof, new pump, new Septic tank. Price \$4,800.00. Terms \$1,600.00.

BUSINESS PROPERTY

54 Feet on US-23 to Tawas River. Price \$5,000.00. Terms.

250 Feet on US-23 in Tawas City. Price \$45.00 per foot.

FARM—Plank Road. 80 Acres and 4 Bedroom Home; Barn, 40x90; Silo. Water in Barn. Very good farm. Buildings in good con-ditions. Price \$15,000.00. Terms \$3,000.00.

WILLIAM BOROSCH **REAL ESTATE BROKER**



RECONVEYANCE NOTICE

any and all interests in or

Liens upon the Lands therein described:

East.

FOR BEAUTY

REVERENCE

Home

11

Auto-Owners will replace your private

passenger car or make a cash settlement

without depreciation If within 90 days from

time car was purchased

new it is damaged to

the extent of total

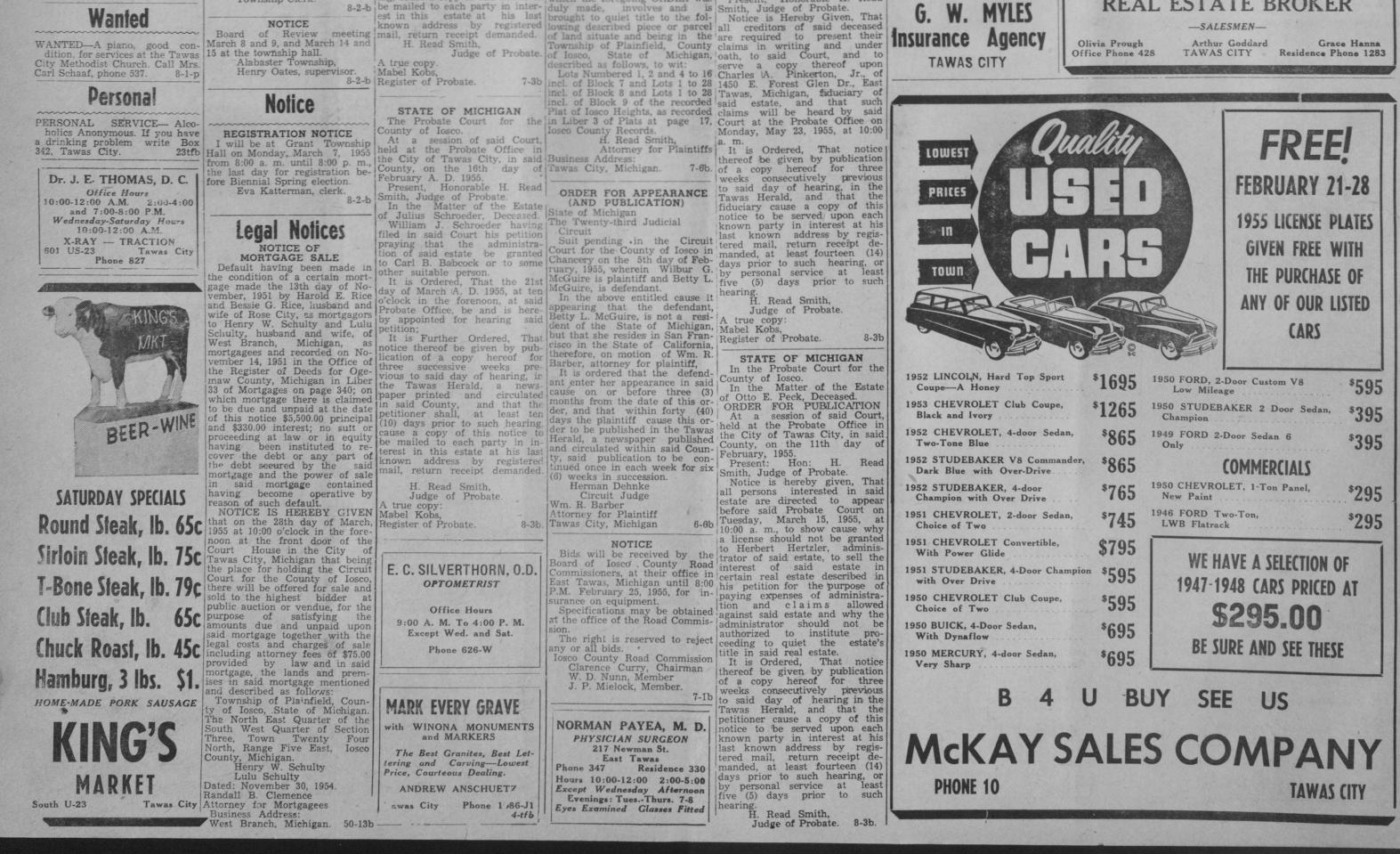
Would your present

policy do this?

055.

complete.

Phone 242



Whittemore News James Freel at the base hospital

William E. Kane
Funeral services were held
from the Forshee Funeral Home
in Twining Wednesday, February
16, for William E. Kane, age 76,
to with a personalsion a program of interesting
travel talks and pictures of the
United States were shown by
Miss Mae Miller, who took an ex-
tended trip last summer.
A very tasty and colorful lunchports a grand trip and enjoyed
many sights of interest, especially
un Cuba where he spent two days.
Mrs. Harry Flanagan enter-
tained a number of friends last
Saturday night with a personal

in Twining Wednesday, February 16, for William E. Kane, age 76, who died early Monday morning, February 14, at the LaOda Rest Home, Kawkawlin. The Rev. Wesley Dafoe of the Whittemore Methodist Church officiated and burial took place in the Tawas City Cemetery. Home, Nawkawlin, The Rev. Wesley Dafoe of the Whittemore Methodist Church officiated and burial took place in the Tawas City Cemetery. Home, Nawkawlin, The Rev. Wesley Dafoe of the Whittemore Methodist Church officiated and burial took place in the Tawas City Cemetery. Home, Nawkawlin, The Rev. Wing members of the Whitten City Cemetery. Home, Nawkawlin, The Rev. Wing members of the Whitten City Cemetery. Home, Nawkawlin, The Rev. Wing members of the Whitten City Cemetery. Home, Nawkawlin, The Rev. Ming members of the Whitten City Cemetery. Home, Nawkawlin, The Rev. Ning members of the Whitten City Cemetery. Home, Nawkawlin, The Rev. Ning members of the Whitten Charters and two little daughters.

IN

Income Home on State St., \$10,500.

ing price per month.

Huron. Across from Locker plant.

2-Bedroom Home. Modern. \$5,500. Terms.

Finance.

99x132 lot.

Toledo, Ohio; three nieces, and four nephews. Out of town relatives who at-tended funeral services were: Mr. and Mrs. Roy Farwell and of Detroit; Mr. and Mrs. Norman Schuster and two daughters of Schuster and two daughters of Schuster and Mr. and Mrs. The Whitemore Women's Club met Wednesday night at the high nostesses. Ten members answered to roll call which was "some place

met Wednesday night at the high on the sick list, is able to be out school with the officers as around again. hostesses. Ten members answered to roll call which was "some place they had visited." After the regular business ses-at Key West and Cuba. He also

EAST TAWAS

NEW-3-Bedroom Home on Wilkinson St. Fireplace, built-in oven, oil furnace. \$15,500. FHA Finance.

NEW-3 Bedroom Home on Adams St. \$10,900. \$900 down. FHA

NEW-3 Bedroom Home on Sawyer St., Fireplace, oil furnace,

Highway and Lake Huron Frontage, 180 feet on US-23 and Lake

Income Property on US-23-Bringing in better than 1% on ask-

See Us Today About New FHA and GI Homes

COMPLETE REAL ESTATE and INSURANCE SERVICE

We SELL Real Estate and Insurance and GIVE Service

DON ANDERSON

2 Bedroom Home on Main St. Nice location. \$5,500 Terms.

IN TAWAS

66 feet frontage on Tawas Bay, US-23 and Tawas River.

at Lake Charles, Louisiana. He reof interesting ports a grand trip and enjoyed

family

friends here wish him a speedy Sunday night in town enroute to recovery. their home in Harrisville.

Burleigh Notes Mrs. Jennie Viele, who has been ill, is visiting at the home of her

Mrs. Barnum is still in serious ghter, Mrs. Henry Snyder, and condition.

City.



24-Hour Ambulance Service

THE TAWAS HERALD

MARY WORTH'S FAMILY

AT 10 O'CLOCK

LAST NIGHT.

spent a day with Mr. and Mrs. Joseph Lomason at Tampa, and enroute home he visited Lt. BACKETDALL CAMES **BASKETBALL GAMES**

A hilarious evening of enter

tainment was enjoyed by a large audience Friday night at the community building in Whittemore when the Junior League Women defeated the high school girls in a basketball game 35-32 and the men teachers defeated the local independents, 32-18. The girl game was a tight ball game with the taller Junior League team finally coming out on top by a

City Cemetery. He was porn November 11, 1879, in Tilbury, Ontario, and came to AuSable, Michigan, in 1881 with his parents, the late more Junior League met at the school on Thursday evening, Schort Bis and pany Mills. He moved to McIvor in 1903 with his parents where he myent to Bay City where he has went to Bay City where he has went to Bay City where he has more and Mrs. Henry Crorey of Toledo, Ohio; three nices, and four nephews. Out of town relatives who at-Minders Will be field. Minders Will be field. Minders Will be field. Nine members of the Whitte school on Thursday evening, February 24, the Methodist Parish House at the Methodist Parish House Mrs. Charles Schuster of Whitte-more and Mrs. Henry Crorey of Out of town relatives who at-Out of town relatives who at-

relatives nor friends.



OH, MRS. WORTH !.. I LOST MY

.THE SHE-WOLVES!

TEMPER LAST NIGHT AND . . AND THREW HIM TO THE WOLVES!

NOW I RUN DOWN

THE HALL IN NOTHING

James

BLUST-ADSIT The euchre club met at Frank Miss Audrey Mae Blust ex-changed wedding vows Friday evening with LaVernge L. Adsit Elon Lambert had the mis-

Sunday, February 27-

white knit suit. home in Whittemore Saturday Miss Arlene K. Partlo of Whit-temore, a cousin of the bride, chose a light blue linen suit with white accessories and a corsage of pink and white carnations for her **Program Schedule** luties as maid of honor.

OGEMAW-PRESCOTT ABA HOLDS ANNUAL MEETING Byron Carpenter, Michigan Artificial Breeders Co-operative

1:00 p. m.—Princeton '55. 1:30 p. m.—Frontiers of Faith. 2:00 p. m.—American Invenfield man, was guest speaker at the annual meeting of the Oge-maw-Prescott ABA held at the 2:300 Know. 2:30 p. m .- Youth Wants To 3:00 p. m.-Background. Richland Township Hall in Prescott on Wednesday evening. Mr. Carpenter presented a series of 3:30 p. m.-American Forum. 4:00 p. m.-Camera - Adven-6:15 p. m.-Weather Man. slides on the operations at the tures. central office in Lansing to the 4:15 4:15 p.m.—Industry on Parade. 4:30 p. m.—This is the Life. udience of 40 farmers and their 5:00 p. m.-Special Assignvives who attended. He also spoke on the plans for future changes in operation due 5:30 5:30 p. m.—Variety Time. 6:00 p. m.—Meet the Press. the untimely death of A. C. Baltzer, secretary-treasurer of the 6:30 p. m.-Roy Rogers. 7:00 p. m.—People Are Funny. 7:30 p. m.—NBC Spectacular. organization since its foundation 11 years ago. He complimented the two inseminators on the 11 9:00 p. m.-Four Star Playpercent increase in settling rate louse. 9:30 p. m.—Amos 'n Andy. 10:00 p. m.—Loretta Young. 10:30 p. m.—Bob Cummings over last year and that more than 20 percent of the cows in the local area were now being served artificially; this rate being much 11:00 p. m.-Goodnight Playnigher than the state average. President Dornace Bellville was in charge of the business meeting. 12:30 a. m.-News. Martin Siegrist, vice president, gave a report on the year's activ-ities of the board of directors. In-seminator-manager, Harry Lick-Monday, February 28-10:00 a. m .- Ding Dong School. 10:30 p. m.—Sing Along. 10:45 a. m.—Shelia Graham. feldt, gave a summary of the year's business. 1:00 a. m.-Morning Movie. Ralph Coulter, Ogemaw County 12:00 noon-Tennessee Ernie agricultural agent, gave a short talk and complimented the board Ford 12:30 p. m.-Feather Your Nest. of directors on its active partici-pation in ABA activities in the 1:00 p. m.—Mother's Movie. 2:15 p. m.—Community Calenpast year. Wayne Erickson of Whittemore was re-elected for a three-year term as director. Ernest Tripp of 3:00 p. m.—The Greatest Gift. dar 3:00 p. m .- The Greatest Gift. 3:15 p. m.—Ken's Korner. 3:30 p. m.—One Man's Family. Prescott was newly elected for a weeney. hree-year term as director. Mr. Baum, owner of the Baum 3:45 p. m.-Ken's Korner. Bean and Grain Company of Standish, showed a very interest-ing series of slides on the growth 4:00 p. m.—Hawkins Falls. 4:15 p. m.—Cartoon Carnival. 4:30 p. m.—World of Mr Mr of a calf from time of insemin-ation to birth. Sween 4:45 p.m.—Modern Romances 5:00 p. m.—Pinky Lee Show. Ernest Tripp and Linda Erick-son entertained the audience with several vocal and musical num-5:30 p. m.-Howdy Doody. doors. 6:00 p. m.-News. pers p. m.-Weather Man. Lunch of ice cream, cake and 6:20 p. m.—Weather Man. 6:20 p. m.—World of Sports. 6:30 p. m.—Tales of the West. 7:00 p. m.—It's A Great Life. 7:30 p. m.—City Detective. 8:00 p. m.—Sid Ceaser. 9:00 p. m.—Medic. not chocolate was served by the officers wives. Sherman News 9:30 p. m.-Make Room for Mrs. Walter Smith was in West Daddy 10:00 p. m.-ABC Fights. Branch for medical treatment 10:45 p. m.—Fight Lore. 11:00 p. m.—News. 11:15 p. m.—Goodnight Playecently Joseph Klish of Tawas City was loing some rabbit hunting here Saturday. Mrs. Joseph Schneider is able to be out and around after a two-12:30 a. m.-News. Tuesday, March 1week illness Mr. and Mrs. Gerald Kohn and 10:00 a. m.—Ding Dong School. 10:30 p. m.—Sing Along. 10:45 a. m.—Shelia Graham. 11:00 a. m.—Morning Movie. family spent the week-end visit-ing relatives in Crump. Evelyn Smith is spending a week's vacation at the home of her parents after spending a week Ford. 12:00 noon-Tennessee Ernie in New York City. She was ac-companied by Germain Bartko-12:30 p. m.-Feather Your Nest wiak of Bay City. 1:00 p. m.-Mother's Movie. Robert Kavanaugh of Bay City spent the week-end at his home p. m.-Community Cal-2:15 endar 2:30 m.—Homemaker's Congratulations to Mr. and Mrs. Robert Stoner Jr. of Flint on the Home Journal. 3:00 p. m.—The Greatest Gift. 3:15 p. m.—Ken's Korner. 3:30 p. m.—One Man's Family. birth of a son. Mrs. Mabel Soner is spending a week with them and getting acquainted with her new 3:45 p. m.—Ken's Korner. 4:00 p. m.—Hawkins Falls. 4:15 p. m.—Cartoon Carnival. grandson. James Brigham is on the sick ist. His friends wish him a speedy 4:15 p. m.—Cartoon Can 4:30 p. m.—World of

ecovery.

JoAnn

in Detroit.

Anschuetz of Tawas

City spent a couple of days at the

6:20 p. m.-World of Sports. 7:45 p. m.—Organ Melodies 6:30 p. m.—Tales of the West. 7:00 p. m.—Corliss Archer. 8:00 p. m.-Chicago Wrestling 8:30 p. m.-Justice. 7:30 p. m.—Dinah Shore. 7:45 p. m.—Musical Varieties. 8:00 p. m.—Texas Rasslin. 9:00 p. m.—Dragnet. 9:30 p. m.—Ford Theatre. 10:00 p. m.—Guy Lombardo. 10:30 p. m.—Channel 5 Playp. m.—Fireside Theatre. p. m.—Circle Theatre. 9:00 house. 10:00 p. m.-Truth or Conse-11:00 p. m.-News. quences 11:15 p. m.-Goodnight Play-10:30 p. m.-Channel 5 Play- house 12:30 a. m.- News. 11:15 p. m.-Goodnight Play-Friday, March 4-10:00 a. m .- Ding Dong School. 10:30 p. m.-Sing Along. 10:45 a. m.—Sheila Graham. 11:00 a. m.-Morning Movie. 10:00 a. m.-Ding Dong School. 12:00 noon-Tennessee 10:30 p. m.—Sing Along. 10:45 a. m.—Shelia Graham. Ford. 11:00 a. m.—Morning Movie. 12:00 noon—Tennessee En 12:30 p. m.-Feather Your Ernie Nest. 1:00 p. m.—Mother's Movie. 2:15 p. m.—Community Cal-Ford 12:30 p. m.—Feather Your Nest. endar 1:00 p. m.—Talking Sense. 1:30 p. m.—Variety Time. 2:15 p. m.—Community Cal-2:30 p. m.-Homemaker's Home Journal. 3:00 p. m.—The Greatest Gift. 3:15 p. m.—Ken's Korner. 3:30 p. m.—One Man's Family. m.—Homemaker's 3:45 p. m.-Ken's Korner. 4:00 p. m.-Hawkins Falls. 3:00 p. m .- The Greatest Gift. 3:15 p. m.—Ken's Korner. 3:30 p. m.—One Man's Family. Sweeney. 3:45 p. m.-Ken's Korner. 4:00 p. m.—Hawkins Falls. 4:15 p. m.—Cartoon Carnival 4:30 p. m.-World of Mr Sweeney. 4:45 p. m.-Modern Romances. 5:00 p. m.-Pinky Lee Show. 5:30 p. m.—Superman. 6:00 p. m.—News. 6:30 p.-m.—Tales of the West. 7:00 p. m.—Story of Milk.

WELL, BIG FELLA! AS OF LAST NIGHT, JUNA, YOU'RE EARLY! YOU MY ROMANCE IS COLDER

ANOSE!

MUST'VE CHEWED

YOUR LEASH

INTO MY

OFFICE.

00

THAN A POLAR BEAR'S

.UNWIND THE

WHOLE BALL

By Alfred Andriola

7:15 p. m.—The Telephone Storybook. 7:30 p. m.—E. Cantor Come

Of

4:15 p. m.-Cartoon Carnival 4:30 p. m.-World of 4:45 p. m.-Modern Romances. 5:00 p. m.—Pinky Lee Show. 5:30 p. m.—Howdy Doody. 6:00 p. m.—News. 6:15 p. m.—Weather Man. 6:20 p. m.—World of Sports.



KERRY DRAKE

MADE IT! THE BALI OF TWINE WENT RIGH THROUGH MY OFFICE

WINDOW!

HASN'T LEFTY CALLED GOODNESS, CHILD! THIS MORNING? -- OR . . YOU SAW HIM SENT A NOTE .. OR ANYTHING?



The beautiful Bel Air Sport Coupe with Body by Fisher

It's highway robbery!

sixes in its field.

For sheer fun out on the road, Chevrolet's stealing the thunder from the high-priced cars!

Up to this year, maybe there were reasons for wanting one of the higher-priced cars. If you demanded something really special in the way of driving fun, you simply had to pay a premium to get it.

Not any more! The Motoramic Chevrolet has changed all that. Who could wish for more excitement than the



new 162-h.p. "Turbo-Fire V8" delivers? (For those

who do, 180-h.p. is optional at extra cost in all V8

models.) Chevrolet also offers the two highest powered

stealing the thunder from the high-priced cars!

Come in and see how the Motoramic Chevrolet is



TAWAS CITY

4:45 p. m.-Modern Romances. 5:00 p. m.—Pinky Lee Show. 5:30 p. m.—Howdy Doody. Walter Smith home. Mrs. Chummy Jordan leaves Monday to enter Ford Hospital 6:00 p. m.-News. 6:15 p. m.-Weather Man




Tawas City

NELKIE'S DAIRY TAWAS CITY

TAWAS HOSPITAL





Cartoon-News

Coming SUNDAY for 3 DAYS March 6-8 'THE BRIDGES AT TOKO RI''

COMING SOON-

"THE BOUNTY HUNTER" "KYBER PATROL" THE DIAMOND WIZARD" "SUSAN SLEPT HERE" "SIGN OF THE PAGAN" GONE WITH THE WIND"

discharged; Gwendolyn Shedenhelm, Tawas City, February 9,

ADMITTANCES— Edward Roy Anschuetz, Tawas, City, February 12, discharged; City, February 8, discharged; February 12, discharged; Shirley Goupil, February 10, East Tawas, February 10, East Tawas,

ary 9, discharged; Edward Sieloff, Tawas City, February 7, dis-charged.
Charles A. Howell, Oscoda, Jenuary 29, Helene Jocks, Oscoda, February 13: May Laidlaw, Ta-was City, February 13; Almy Neibert, Tawas, February 14; Louise Har-wood, East Tawas, February 11; Harold Andress, East Tawas, February 9; Ada Christenson, Oscoda, February 9; Ada Christenson, Oscoda, February 12; Harvey VanPatten East Tawas, February 13.
BIRTHS— To Mr. and Mrs. Alvin Stenul-son, Oscoda, a boy, Daniel Maurice, February 17. Weight eight pounds 13½ ounces. To Mr. and Mrs. Keith Chrietz-berg, Oscoda, a boy, Karl David, February 17. Weight six pounds, 12/2 2
Tawas City, Gressemeyer, East Tawas, February 15. BIRTHS— To Mr. and Mrs. Robert Car-mack, Oscoda, a boy, Gregory
To Mr. and Mrs. Robert Car-mack, Oscoda, a boy, Gregory
To Mr. and Mrs. Robert Car-mack, Oscoda, a boy, Gregory
To Mr. and Mrs. Robert Car-mack, Oscoda, a boy, Gregory
To Mr. and Mrs. Robert Car-mack, Oscoda, a boy, Gregory
To Mr. and Mrs. Robert Car-mack, Oscoda, a boy, Gregory
To Mr. and Mrs. Robert Car-mack, Oscoda, a boy, Gregory
To Mr. and Mrs. Robert Car-mack, Oscoda, a boy, Gregory
To Mr. and Mrs. Robert Car-mack, Oscoda, a boy, Gregory
Tawas City Commercial— Thursday Night
Tawas City Commercial— Thursday Night
Tawas City Commercial-trustay Night
Tawas City Commercial-trustay Night
Tawas City Commercial-trustay Night

and Mrs. Robert Car- Tawas City Commercial-To Mr. mack, Oscoda, a boy, Gregory Christopher, February 20. Weight Alpena Candy Co. To Dr. and Mrs. Victor W. Tawas City Rec. . Kershul, East Tawas, a girl, Karol Lansky Service Jo, February 20. Weight eight Toms' Pure Oil

Kershul, East Tawas, a girl, Dian Meg,
February 12. Weight eight
pounds, nine ounces.Toms' Pure Oil15½ 12½
14½
14½
14½
14½desire to
unith the church will be required
to attend the training sessions.
The classes for adults who con-
the held Sunday evenings of
March at 8:00 p. m. Duplicate ses-
ings for any unable to
sounces.the department for the duplication
search.To Mr. and Mrs. George Smith
Tawas City, a girl, Kathy Ann,
February 9. Weight five pounds,
tram High Series:
To Mr. and Mrs. William Hil-
February 12. Weight eight pounds, two
ounces.Hester's Market
Series:
Subscription
Sally'sMarch 21
Series:
Weaver
Sally'sMarch 21
Series:
Weaver
Sally'sTo Mr. and Mrs. Dan Beamish,
East Tawas, a girl, Marion Sue,
February 11. We ig ht seven
pounds, 1½ ounces.Individual High Single:
Sally'sMarch 21
Series:
Sally'sMarch 24
SollardTo Mr. and Mrs. Dan Beamish,
East Tawas, a girl, Marion Sue,
Sally'sTo Mr. and Mrs. Dan Beamish,
East Tawas, a girl, Marion Sue,
Sally'sLusic Series: Pounds, 142
Sally'sDulrich-M. Forney 235.
Sally'sTo Mr. and Mrs. Dan Beamish,
Sally'sTo Mr. and Mrs. Dan Beamish,
Sally'sTo Mr. and Mrs. Dan Beamish,
Sally'sTo Mr. and Mrs. Dan Beamish,
Sally'sTown and Mrs. Dan Beamish,
Sally'sTown and Mrs. Dan Beamish,
Sally'sTown and Mrs. Dan Beamish,
Sally'sTown any senior.Town any senior.To Mr. and Mrs. Dan Beamish,
East Tawas, a girl, Marion Sue,
Pounds, 142 ounces.Town any senior.Town any senior.Town any senior.To Mr. and Mrs. Dan Beamish,
February 11. We ig ht seven
pounds, 142 ounces.

pounds, 1½ ounces. To Mr. and Mrs. Richard Har-wood, East Tawas, a girl, Donna Marie, February 11. Weight nine pounds. 11% ounces. Drewry's pounds, 11% ounces. Hamilton Bakery

Johnny Pfeiffer's

ST MARY'S GUILD The St. Mary's Guild of Christ Brooks Real Estate 15 21 The St. Mary's Guild of Christ Episcopal Church met at the home of Mrs. Richard Jennings Tuesday evening, February 22. Mrs. George Rice led the business meeting and Mrs. Dwight Wood had charge of devotionals. Mrs. George Mice and Mrs. Dwight Wood had charge of devotionals. Mrs. George Mice and Mrs. Dwight Wood had charge of devotionals. Mrs. George Mice and Mrs. Dwight Wood had charge of devotionals. Mrs. George Mice and Mrs. Dwight Wood had charge of devotionals. Mrs. George Mice and Mrs. Dwight Wood had charge of devotionals. Mrs. George Mice and Mrs. Mrs. A. J. Sevener, Mrs. Schlaack, Mrs. A. J. Sevener, Mrs. J. P. Stepanski, Mrs. Charles VanHorn and Mrs. W. A. Greg-Ory. The Girl Scouts, with Mrs. George Myles as program chair-man, will present the program at the new treeting March 9.

Men's Majors-Tuesday

East Tawas

Silver Valley

Altes Pfeiffer's

Wickert's

had charge of devotionals. The program theme was on "Brotherhood" in observance of Brotherhood Week and was led by Mrs. Grant Shattuck. Hidividual High Series: IA. Staud-acher 563; P. Klein 511.

by Mrs. Grant Shattuck.

Sponsors Pot-Luck

for the observances.

The pastor is in charge of the program. The most recent teach-ing materials published by the church headquarters will be used in the presenting of Methodist background, beliefs, church organization and church vows.

Ciety in Japan will speak on troit on Saturday and Sunday March 16. On March 23 the Rev. gave a splendid report of the con-Charles Mercer of the Tawas City ference.

and Hemlock Baptist Churches is coming again as in other years. The Rev. Joseph Dibley of Caro will speak on March 30. Morley as chairman. A bazaar will be held later with Mrs. Flora 18 10 Membership classes for youth 16½ 11½ will be held Sunday afternoons of The cancer committee

day evening. Program chairman was Mrs. Glen Schlaack. Dr. Kershul also answered questions concerning family relations. Hostesses for the evening were: Mrs. Schlaack, Mrs. A. J. Sevener,

McIVOR NEWS
 21
 Mrs. Merlin Jordan and entri

 16½ 11½
 Mrs. Merlin Jordan and entri

 16
 12


 13
 15

 14
 16½

 11½
 16½

Tright Team Series: Chain's 2199. Team High Single: Chum's 795; Barnes 764. High Individual Series: Mary Aixey 527; M. Cadorette 490. High week

Announce Engagement-



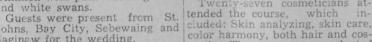
Saginaw for the wedding.

will be held later with Mrs. Flora Guests of Hale WSCS-

Hiram Ulman

Funeral services for Hiram The WSCS of East Tawas Methodist Church met Tuesday Miss Anita Roach, daughter of Mrs. Elsie Roach of Tawas City, ity, were held Saturday at Mount church. Miss Ruby Evans, presi-





A very interesting program was presented by Hale members. Mrs.

Wesley Dafoe sang and Mrs. Wyatt led the devotions.

East Tawas Methodist WSCS

When you feel like the family treating

To some downright delicious eating

Your money couldn't be better spent

1533

Then to buy Hot Cross Buns

Our hot cross buns, made from a specially rich dough, genermetics. The course was conducted

ously spiked with raisins and flavored to the "queen's taste" are really a food "fit for the by Miss Neibhur from New York who has had 25 years experience, Twenty-one members of the Ta-was City WSCS of the Methodist gods.'

HAMILTON'S TAWAS BAKERY

The successful farmer is the guy who put the "arm" in farm.

East Tawas



Mrs. Chester Davis of Sand Lake, were united in marriage at the Emanuel Lutheran Church on Saturday evening, February 19. The Rev. Leonard Newman of Gainted at the candlelight corre-volug man he left here in 1915

Davis-Roach

The Rev. Leonard Newman of-ficiated at the candlelight cere-mony. More than 150 relatives and friends attended the service. Given in marriage by her brother, James Roach, the bride chose a white nylon lace gown with fingertip veil of nylon net. She carried a colonial bouquet of stephanotis and lilies of the val-ley. Maid of honor, Miss Darlene Bariger, wore a waltz length dress of coral lace. The brides-maid, Miss Dorothy Davis, sister of the groom, also chose a waltz



The cancer committee chairman

16 12 March at 3:00 p. m. Youth who 15¹/₂ 12¹/₂ desire to unite in membership 14¹/₂ 13¹/₂ with the church will be required 14¹/₄ 14¹/₄ to attend the training sessions. 15¹/₄ 14¹/₄ to attend the training sessions. 16¹/₄ 14¹/₄ 14¹/₄ to attend the training sessions. 16¹/₄ 14¹/₄ 14¹/₄ 14¹/₄ 14¹/₄ to attend the training sessions. 16¹/₄ 14¹/₄ 14



HEALTH and

Here are dependable quality products that aid in protecting your health against "winter rundown" and yourself against the discomfort of wintry weather yet to come. At our low, low prices, these timely values represent healthy economy to comfort your budget. So check your needs, then shop and save at our HEALTH AND COMFORT SALE.



ividual Single: Mary Lixey Jean Fisher 185.

12

21

19


16 20

Mr. and Mrs. Lloyd Newvine entertained relatives over the week-end.

Kenneth Pringle and daughters, Norma and Beverly, visited their wife and mother, Mrs. Buelah Pringle, who is in the Tawas Hospital. Her friends wish her a

George Strauer spent the week-Valley 903.

Valley 903. High Individual Series: Jack Dodson 566; Howard Dietzel 565; High Individual Single: Jack Dodson 216; H. Dietzel 211; Stan Misener 211.



Dodson 216; H. Dietzel 211; Stan Misener 211. Camp Fire Girls Tea The Camp Fire Girls of the community held a tea at the Odd Fellow Temple on Sunday after-noon, February 20, at 3:30. There was a large attendance of parents and friends. The guests were served from tables decorated with pine cones and Washington sug-gestions. During the serving the girls entertained with piano and clarinet numbers. A program was given by the

A program was given by the four groups with Mrs. Elmer Werth acting as chairman. Mrs. Ted Kyser's group gave a skit en-titled "All A merican." Mrs. Werth's group presented a gues

Werth's group presented a ques-tion-answer program on "Famous Men and Women in History of the Werth's group presented a ques-tion-answer program on "Famous Men and Women in History of the Eighteenth and Nineteenth Cen-turies." Mr. and Mrs. George Blust and daughter, Cindy, of National City and Mr. and Mrs. George Freel attended the wedding of Audrey

A TV amateur hour of music and talks was given by Mrs. George Davidson's group. Mrs. Mrs. and Mrs. Donald Briggs and Joseph Allen's group of seventh two sons of Flint spent the week raders presented a play entitled end with their parents, Mr. and 'I Knew Abe," in costumes of the Mrs. Leon King.

day of Abraham Lincoln bringing in his personal friends and family, who figured in his brilliant spent the week-end with his Thompson, and Mrs. Marian Mrs. Mr. and Mrs. Wesley Dunham

Altar Society Card Party— The Pope Prus X Altar Society will hold its next meeting March 3 at the Hale Community Build-ing at 3:00 p. m. Following the business meeting the women will have a card party. Coffee will be the only refresh-ment served during Lenten season. Ladies of the parish are in-vited to attend. Eighteen ladies Mr. and Mrs. Wesley Dunham of Saginaw and Elwood Du Ladies of the parish are in-vited to attend. Eighteen ladies were present at the February 3 Partlo and families. Mrs. Harrison Snyder and Mrs. Kenneth St. John attended a

eachers meeting at Gladwin on The Past Noble Grands of Irene Rebekah Lodge will meet at the Odd Fellow Temple next Thursday, March 3, for a 1 o'clock luncheon and meeting following. of Friday. and do it yourself.

A top Communist party leader The Japanese government re-has announced that Yugoslavia portedly is ready to open peace has abandoned the collectiviza-treaty talks with the Soviet Union.

