

# THE TAWAS HERALD

SEVENTY-FIRST YEAR Five Cents Per Copy

TAWAS CITY, MICHIGAN, THURSDAY, MARCH 10, 1955

Two Dollars Per Year

Tawas City Council

The Tawas City council au-orized the hiring of Fred Swartz

Hires Regular Bookkeeper MayorAsks for

recently requested in the interest in the matter in the term in the second second ingly. The new position was established at city hall to relieve the work load on the elected city clerk. The clerk's yearly salary will be reduced accordingly. Among other matters taken up during the meeting, Reginald B. Bublitz, superintendent of public works, told the council that it had raised the interest of the signs would be shipped within three weeks. He said that it had raised the interest of city officials, as they have been working with the conservation and health departments to improve the river and lake frontage and to date the city's records show no notice from the departments as to these violations." Mayor Myles said that he methy and the second show no notice from the departments the said that the prove the river and lake frontage and to date the city's records show no notice from the departments as to these violations."

NUMBER 10

'Filled-In Land'

#### TAWAS CITY

Florida, for a three-week vaca

tion. Mr. and Mrs. Lloyd Finley and son, David, of Indian Lake and Charles Binder spent two days in Chicago last week with James Finley, who left for Tokyo, Ja-pan, on Saturday for service in the United Craise Armord Foress

pan, on Saturday for service in the United States Armed Forces. The Past Master Degree will be exemplified by Iosco Chapter No. 83, R. A. M., in the Tawas Masonic Temple tomorrow night, Friday, on a class of candidates. All Royal Arch Masons are in-vited

All Royal Arch Masons are in-vited. Mrs. Fred Blust of Pontiac spent a couple of days here last week. Mrs. Ross Kitchen has return-ed to her home in Sterling after a week's visit with Mrs. Ira Horton. L. G. McKay Jr., Harold Col-by Charles Quarters and Leon

a week's visit with this Horton. L. G. McKay Jr., Harold Col-by, Charles Quarters and Leon-ard Schrieber inspected the new Chevrolet line of the task force fleet of trucks at the proving grounds at Milford last Wednes-day. day.

Mr. and Mrs. N. E. Thornton and daughter, Ruth, spent the week-end in Rochester with rel-

**Defeat Hale and** Harrisville for **Class D Honor** 

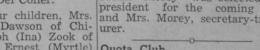
# Mr. and Mrs. Albert Mallon Left Monday for St. Petersburg, Florida for at bett Mallon thorized the hiring of Fred Swartz as city bookkeeper at its regular meeting Monday night. Mr. Swartz, who took over his new duties on March 8, will be hired on a three-month trial period, during which time he will work with city clerk, Albert H. Buch, in revamping the city govern-ments present-day bookkeeping system . The new city employee has had many years experience as bookkeeper and clerk, having worked in the one-time Ealy Mc Kay and Company Bank at Tawas City and later spent sev-eral years in a Detroit banking firm. The new position was estab



consist of musical selections by the Tawas Women's League. The hospitality committee will be Dr. Zella Muillenburg, Mrs. Grace Miller, Miss Edna Otis and Miss











\$2260.88

delivered locally!

\*2-door, 6-passenger Buick SPECIAL Sedan, Model 48, illustrated Optional equipment, accessories, state and local taxes, if any, additional. Prices may vary slightly in adjoining communities. Even the factory-installed e ou may want are barge as: Heater & Defroster . . . \$81.70; Radio & Antenna . . . \$92.50.

furnace, garage attached. FHA Terms. Income Home on Locke Street. 3 Furnished Apartments, laundry

facilities, small garden plot. \$10,550. Terms. Income Home on State Street. 2 Apartments, new roof, 66 gal. electric hot water heater, 2 gas furnaces, completely in-sulated. \$10,500. Terms.

2 Bedroom Home on Main Street. 3 Years Old. Nice location. \$5,750. Terms.

2 Bedroom Home on Alice Street. Fireplace, oil furnace, hard-wood floors. \$10,500. Terms.

2 Bedroom Home in Ottawas Beach Subdivision. Large lot, 1 block from Lake, oil furnace. This is a year 'round home. \$6,950 Termss.

### IN TAWAS CITY

2 Bedroom Home near Tawas River. \$5,500. Terms. 66 Feet frontage on Tawas Bay, US-23 and Tawas River. Commercial.

Income Property on US-23 in Tawas City. Paying better than 1% per month on investment.

LOTS-Tawas City, East Tawas and Big Island Lake. LOTS-on US-23 in Lake Huron Beach Subdivision. Several Business Opportunities in Oscoda

See Us Today About New FHA and GI Homes

COMPLETE REAL ESTATE and INSURANCE SERVICE

We SELL Real Estate and Insurance and GIVE Service



smen-

W.	AYNE	D. LESLIE	—Sale
20	New	man St	Fast



by the Division of Christian Edu-cation of the Michigan Council of Churches, and is one of 30 E. D. Crandall of Lake City one-day institutes being held in spent Tuesday with his mother, the state. Churches from Arenac Mrs. M. A. Crandall. Iosco, Ogemaw and Oscoda Counties are invited to send Mr. and Mrs. James F. Mark their pastors and school staff returned Tuesday from a few workers. days visit in Detroit. A team of five experienced leaders led by the Rev. Lloyd Harrison grant the week end f Harrison spent the week-end struction in departmental con-t the home of Mrs. Julius ferences dealing with kindergarten, primary, junior, junior high \* \* and administrative work. A sixth Mrs. May McMurray is visiting member of the team will be in latives in Flint. charge of a fine exhibit of vaca-Mr. and Mrs. A. E. Bartlett tion church school texts and materials on the theme, "Jesus, were Bay City visitors this our Guide for Daily Living. week. The sessions of the one-day in-stitute will begin with registra-\* \* Mr. and Mrs. Edward Graham tion at 9:30 and conclude at 3:30 Sr. returned yesterday from a p. m. visit with relatives at Bay City. Luncheon will be served at Mr. and Mrs. Blythe Allen of Bay City were week-end visitors on the Hemlock Road. Mexico's\_first aerial squadron is ready to enter combat duty in the war. Charles Hamilton, president of the Tawas City Chamber of Commerce, reports that Bay \* \* City mercantile firms have given more than \$200.00 toward build-ing a recreation building in the PILES SHRUNK Tawas City Park. without surgery! CECIL W. CABBLE IN CASE AFTER CASE PAIN STOPPED

St. Joseph's Circle Party A circle party of women of St. oseph's Catholic Church met at NEW STAINLESS In 90% of cases NEW STAINLESS FORM now ALSO AVAILABLEI Ointment stopped bleeding, re-duced swelling, healed cracking... WITHOUT SURGERY! Pain was stopped or materially reduced. Pazo acts to soothe, relieve itching instantly. In tubes, also modern Suppositories. Get Pazo® at drug-gists for wonderful fast relief, home of Mrs. Lenore Legg Thursday evening. Prizes games were won by Mrs. ast for games were won by Mrs. Paul Ropert Jr. and Mrs. Anna Gerschbacher. The house prize went to Mrs. Maurice Lorenz. ments of tarts and coffee.

#### ID you think you couldn't afford the price of a new 1955 Buick?

You certainly can - if you can afford any new car. And we proudly show our price here to prove it.

For the delivered price of the Buick SPECIAL Sedan shown here is sharply competitive with those of the three best-known smaller cars-lower, in fact, than some models of those same cars.

#### **Buick Sales Are Soaring**

That's one big reason why Buick production and Buick sales are hitting all-time record highs today-and why Buick is outselling all other cars in America except two of the best-known smaller cars.

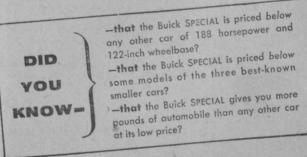
But an even bigger reason is this fact:

The price you pay for a Buick buys you a lot more automobile than the same money buys elsewhere.

It buys you big-car room and size and comfort and brawn. It buys you Buick styling, Buick power, Buick handling, Buick ride steadiness - and the fun and pride and satisfaction of bossing the hottest car of the year.

And it buys you the widest choice in the industry today. For there's a Buick to fit any price range you name - the low-price SPECIAL, the high-powered CENTURY, the extra-roomy SUPER, and the custom-built ROADMASTER.

So why not come in and see how easy it is to swing the Buick beauty you've got your heart set on? Then you'll see why the thrill of the year is Buick in a lot more ways than one.



# Thrill of the year is Buick

\*\*\* WHEN BETTER AUTOMOBILES ARE BUILT BUICK WILL BUILD THEM-- MILTON BERLE STARS FOR BUICK - See the Buick-Berle Show

WM. LOOK & SONS

**200 NEWMAN STREET** 

EAST TAWAS

#### Engagement Announced



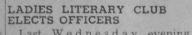
Mr. and Mrs. Frank Lansky of this city announce the engage-ment of their daughter, Dorothy, to Earl Edmonds, son of Mr. and Mrs. Leslie Edmonds of Flint. Mrs. Leslie Edmonds of Flint.

tions and snapdragons with white satin hearts made an attractive table centerpiece. Plans are made for a summer wedding. The guests also helped Miss

The Whittemore Home Dem-onstration Group met at the home of Mrs. Henry Hasty on Monday evening. The vice chair-man, Mrs. Theodore Bellville, presided over the business meet-ing. Tentative plans were made to hold lessons on dish and tex-tile painting in the spring. A lesson "Quick and Thrifty Meals" was given by Mrs. Leo Sylvester and Mrs. Bellville. The next meeting will be held

Sylvester and Mrs. Bellville. The next meeting will be held on March 14 at the home of Mrs. Ernest Smith with pot-luck re-freshments to be served. Mrs. Henry Hasty will conduct a les-son on knitting at the meeting. All those who plan to do knitting should bring their yarn and knitting needles to the meeting. MAOMI CIRCLE The Naomi Circle of the RLDS Woman's Department met with Mrs. Alton Long Thursday eve-ning. Lessons on "Higher Levels" by Blanche Wesley have been completed. The next meeting will be with Mrs. William Rouillar Thursday, March 17, at 2:00 p. m.

FILM



Last Wednesday evening March 2, the annual election of Club was held at the business session. The following were elected: Mrs. C. S. Everett, presi-dent; Mrs. Arthur Bloesing, first vice president; Mrs. Ada Freeland, second vice president; Miss Edna Otis, recording secretary; Mrs. Charles Bigelow, financial secretary; Mrs. Harvey Watson, treasurer; Mrs. L. G. McKay, trustee-three years; Mrs. R. G. Schreck, trustee-two years; Mrs. J. A. Carlson, trustee-one year. The program consisted of piano selections by Miss Barbara Hester and a demonstration of the Singer sewing machine by Mrs. Hock.

Refreshments were served from a table in a color scheme of yellow and green. The table, centered with a floral arrangement of yellow snapdragons, white carnations and green

Farrand. The announcement was made at a dinner party for 30 guests at the Lansky home Saturday eve-ming, February 19. White carna-tions and encodergenes with white

WHITTEMORE

Mr. and Mrs. Earl Cousino and Lansky celebrate her 18th birth-day anniversary. Whittemore HDA Group The Whittemore Home Dem-The Whittemore Home Dem-



A GALAXY OF STARS will feature the 13th annual Detroit Sports, Boat and Travel Show, sponsored by the Detroit Sportsmen's Congress and The Detroit News, at the Michigan State Fairgrounds, March 12 through 20. There will be Gaynor and Ross, sensational roller skating act; Russ Dotson and bis Diving Collegians; Sandy the Seal; Cal Barry and his Retrievers; The Nissens trampoling act; Oldfield and Ware, comedy gymnasts; The Honey Girls, acrobatic stars, and Bruce Sieloff and Bob Sharp, two of Michigan's most outstanding archers. The big show offers a panorama of vacation spots and of the fields and streams of Michigan, as well as a preview of new products for fishing, hunting, boating, and other outdoor sports.

**Booth Ready** for Big Show

> Final preparations for the Tawas Chamber of Commerce's booth at the 13th annual Detroit booth at the 13th annual Detroit
> Sports, Boat and Travel Show
> are being made this week. The
> booth is nearing completion and
> will stage its annual Irish Minstrel Show on St. Patrick's Day,
> March 17, at the Whittemore
> community Building, Whitteby the Detroit Sportsmen's
> Congress and the Detroit News
> and is held at the Michigan
> State Fairgrounds.
> The big show offers a panorama of vacation spots and of the
> the summer will be director.
> booth is nearing completion and
> booth is nearing completio

Stop in now for your flash bulbs and Kodak Film. You won't want

never taken flash shots, we'll show you how easy it really

#### THE TAWAS HERALD

#### **Hale News**

Funeral services for Arthur McIllmurray were held at the Forshee Funeral Home Wedneslay. Mr. and Mrs. Clyde Mont-

gomery and Karen of Tawas City called on his mother Wednesday evening. The John Deere show put on by the Hale Hardware Company on Thursday was well attended. Mrs. John Mortenson of Long Lake is in Tolfree Memorial Hospital at West Branch with

Mospital at west branch with pneumonia. Mrs. Kate Evans and Mrs. Herbert Hertzler of East Tawas attended the health clinic at Hale Tuesday. Mrs. Donald Daley is home from the hospital at West Branch where she underwent a serious operation

operation

Herman Huber is home from a short vacation with relatives in Detroit.

Mr. and Mrs. Jack Daugherty Mr. and Mrs. Jack Daugherty and family of Pontiac spent the week-end with her mother, Mrs. Cora Johnson. On Sunday the Daughertys, Mr. and Mrs. Dale Johnson and family and Mrs. Cora Johnson visited their son and brother, Clyde Montgomery of Tawas City, and the men did a little fishing. little fishing.

Mrs. Peggy Redmond has been very ill with the flu the past week. Mrs. Jack Richards has been helping care for her. Mr. and Mrs. Carl Widing

Ecorse spent the week-end with their son, William Widing, and family

Mr. and Mrs. Delois Allen gave a birthday party Sunday evening in honor of their one-year-old son, Kim, and Hans Greve's 75th

birthday. Mrs. Priscilla Salisbury is on he sick list. Lyle Bielby was out of school wo days with the flu.

Audie Johnson Auxiliary to Celebrate Post Anniversary

Audie Johnson Unit, American Legion Auxiliary, met Mon-day evening at the Legion Hall with Mrs. EvelynPrice presiding. Plans were made to celebrate the post anniversary with a birthday dinner on March 27. The 10th District meeting will be held in Bay City on Sunday, March 20, with a dinner at 2:00

p.m. The unit voted to endorse Dorothy Harmon for first vice president of the district. Mrs. Price reported on community service, Grace Misener on Amer-icanism and Dorothy Harmon on the 10th District meeting held

Refreshments were served after the meeting carrying out St. Patrick suggestions. The table

decorations were a shamrock centerpiece and green candles in green holders. The birthdays of Fern Scott, Mary Lixey and Ruth Stump were observed and

they were presented with gifts The serving committee mem-bers were Mrs. Grace Miller, Mrs. Gertrude Kunze and Mrs. Emma



crowned queen of the Tawas Area Homecoming recently. Due to a delay in shipment from the photo engraver, this picture did not arrive in time for the deadline .- Tawas Herald Photo.

Including production of sand Wayne-Major Airport at and gravel, Michigan has min-eral industries in all but four of second largest airfield in acreage its 83 counties. in the world.



49c

- 89c

TAWAS CITY

- -

ST

PRESCRIPTIONS

DRUG



to miss getting special pictures of your party fun. If you've is.

# Whittemore Race **Club Will Stage Minstrel Show**

The big show offers a pano-fields and streams of Michigan, as well as a preview of new products for fishing, hunting, boating and other outdoor boating and other outdoor sports. Representing the Tawas Chamber of Commerce at the show will be Elwood Bronson, president of the local group.

You Must

SEE IT

**KENTILE** 

**CORK TONE** 

• It comes in a Choice of Shades

**ASPHALT TILE** 

TAWAS BAY

TO

The ALL NEW

at Detroit

### Camera Department GOULD REXALL DRUG STORE



## Come In and See Our Complete Real Estate Listings for This Area **Tawas City Homes**

- BAY DRIVE-3 Bedroom Home. Living room, Kitchen, Bath, Garage. Large Lot. Price \$8,000.00. Terms.
- FIRST STREET-2 Bedroom Home. Living room, Kitchen, Bath, Utility room. Price \$10,500.00.

216 SIXTH AVENUE-1 Bedroom down, room for 3 up. Living room, Dining room, Kitchen, Glass Porch, Garage. Price \$6,500.00. Terms.

SEVENTH AVENUE—Home and 4 lots. Price \$3,500.00. Terms. PLANK ROAD near M-55—New unfinished Home. Material fur-nished to finish. Price as is \$5,000.00.

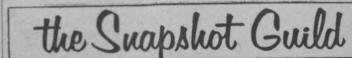
NATIONAL CITY-3 Bedroom Home and 2 Acres. Home Mod-ernized. Price \$4,800.00. Terms.

INDIAN LAKE-3 Bedroom year round Home. Oil Furnace. 2 Lots Terms.

FLOYD LAKE—New 2 Bedroom Home. Living room, Kitchen combination, Bath. Knotty pine inside and outside. Price: \$5,100.00. Terms.



president of the local group, Cecil Cabble, James Martin, O.E. Ostrander, C. V. Miller, Edwin Habermehl, Donald Watson, Dale Butterfield, John Pinter, Wilmer Webber, Louis Gorham and Tony DeFilippi.





one else drew, to make silhou- You can also snap silhouettes ettes. All you need is your camera indoors at night. Once again, you and your imagination put into ac-tion at the same time—that'll give time stretching it across an open you original ones that are truly doorway so that you can put a your own creation. light behind it.

The first thing to know about Just as for daytime shots, you snapping a silhouette is the posi-tion of your light. Usually, we take pictures with the light in the light in the short of the sheet and make your time exposure.

take pictures with the light in front of the subject. But for a silhouette, it definitely has to be subject that can be depended upon subject that can be depended upon For indoor silhouette making, a sheet makes a good background. On a sunny day and constructs On a sunny day you can stretch out most babies and pets. But the sheet over a window and pose your subject—in profile, of course in front of it. Docho, of course -in front of it. Darken the rest move and ruin one picture. If it of the room as much as you can and you are ready to make a sil-bouette. This will be a short time John Van Guilder

Sloan.

Ogemaw-Prescott ABA Meeting Dornace Bellville was re-elected president of the Ogemaw-Prescott ABA at the organ-izational meeting held at the Wayne Erickson home on Tues-day evening, March 1. Martin Siegrist was re-elected vice pres-ident and Orrille Sheffer was ident and Orville Sheffer was elected to another term as secreelected to another term as secre-tary-treasurer. Other officers in-clude Directors Richard Miller, Ernest Tripp and Chester Burtch. The inseminators are Harry Lickfeldt and Wayne Erickson. The report for February showed 49 calls. One new mem-ber, Donald Mason of Prescott, was added during the month. Wayne Erickson was selected as delegate to the annual meeting of the Michigan Artifica Breeders Co-operative to be held at Lansing on March 17. Resolu-tions to be acted on at this meeting were discussed. Lunch of ice cream and cake with coffee was served at the close of the meeting. The April meeting will be held at the Ernest Tripp home.

Dismantled sawmills have left a small sawdust mountain, 1,000 feet long, 600 feet wide and 100 feet deep in Cheboygan.

Cottagers near Klinger Lake in St. Joseph County can strike water anytime by just thrusting a pipe into the ground.





PHONE 164

# Whittemore News

William Fuerst won the grand<br/>prize, a lady's mink cape, in a<br/>contest sponsored by the Sag-<br/>inaw branch of the General Elec-<br/>tric Company Thursday night.Mrs. Theodore Bellville re-<br/>turned Saturday from a week's<br/>visit in Detroit. Her daughter,<br/>Flavia, accompanied her home.<br/>Edward Duengel of Flint<br/>spent Wednesday and Thursday<br/>here with William Austin.<br/>Word has been received from<br/>Clinton Wice of Kearney, Ne-<br/>braska, that he is ill in a hospital<br/>there. He is a brother of Ezra<br/>Wiee of this city.called on Paul Anschuetz and at<br/>other homes on M-55 Monday<br/>afternoon.2:15 p. m.-Ca<br/>dar.<br/>2:30 p. m.-Th<br/>3:00 p. m.-Th<br/>3:00 p. m.-Th<br/>3:00 p. m.-Th<br/>3:15 p. m.-Ca<br/>there Journal.William Fuerst won the grand<br/>inaw branch of the General Elec-<br/>tric Company Thursday night with a<br/>good attendance. The chapterMrs. Theodore Bellville re-<br/>turned Saturday from a week's<br/>spent Wednesday and Thursday<br/>here with William Austin.<br/>Word has been received from<br/>Wiee of this city.called on Paul Anschuetz and at<br/>other homes on M-55 Monday<br/>atternoon.2:15 p. m.-Ca<br/>dar.<br/>2:30 p. m.-Th<br/>3:00 p. m.-Th<br/>3:45 p. m.-Ke<br/>Week.Whittemore Chapter, Order of<br/>Eastern Star, held its regular<br/>meeting Thursday night with a<br/>good attendance. The chapterMrs. that he is ill in a hospital<br/>there. He is a brother of Ezra<br/>Wice of this city.Mr. and Mrs. Theodore An-<br/>schuetz spent Thursday evening<br/>with the Edward Krumms on the<br/>Townline.Sweeney.<br/>4:45 p.1.-Me

meeting Thursday hight with a there. He is a brother of Ezra with the Edward Krumms on the Townline. Wice of this city. Mr. and Mrs. Edward Palarski is a boy to Wolverine State of Luther spent Saturday with this summer. A white elephant sale is Mr. Palarski is a former teacher John McArdle Sr. was in Sag-

A white elephant sale is Mit Palaski is a former teacher lanned for the April meeting of D.E.S. Refreshments were served ater in the dining room. Mit Palaski is a former teacher William Fuerst and son, Den-nis, spent Friday afternoon in Saginaw. Saginaw. Saginaw. Saginaw. planned for the April meeting of here OES

Diamited for<br/>Refreshmentsis, spent Friday afternooninNet resided over the meeting<br/>to roll call which was their fa-<br/>vorite recipe.nis, spent Friday afternooninNet resided over the meeting<br/>to roll call which was their fa-<br/>vorite recipe.nis, spent Friday afternooninNet resided over the meeting<br/>to roll call which was their fa-<br/>vorite recipe.nis, spent Friday afternooninNet resided over the meeting<br/>to roll call which was their fa-<br/>vorite recipe.nis, spent Friday afternooninNet resided to give a dona-nis, spent Friday afternoonininNet resided to give a dona-nis, spent friday afternoonfriday afternooninNet resided to give a dona-nis, spent friday afternoonfriday afternoon</t

to roll call which was their it was the first difference of the recipe. The club voted to give a dona-tion to send a boy to Wolverine State this summer. Election of officers was held with the following being elected to office for the coming year: Mrs. August Miller, president; Mrs. Roy Charters, vice presi-dent; Mrs. Roy Leslie, secretary; mrs. August Freel, treasurer. A very tasty lunch was served later. Doctor Milligan gave a very interesting talk on chiropractic work and explained many things

work and explained many things in hor work in her work.

(Too late for last week.) been in the service more than

Mr. and Mrs. William Hasty and Mr. and Mrs. Albert Hasty and family of Sterling spent Spent brownith Mr. and Mrs. William Boettner of Bay City spent the week-end Wr. and Mrs. Andrew An-schuetz were Friday evening visitors of the Herman Fahselts and Mrs. Albert frags, ily of Sterling spent here with Mr. and Mrs. Melvin Bowen. Melvin Sterling Strategies of the the second visitors of the the second visitors of the the second visitors of the second visitors o Henry Hasty.

Henry Hasty. Mr. and Mrs. Arden Charters and family spent Sunday in West Branch with Mr. and Mrs. Branch With Mr. Branch With Wr. Branch With Wr. Branch With Wr. Branch With Wr. Branch Wrs. Bra Mr. and Mrs. Elmer Burlew of visited the daughters of Clayton

Theodore Jackson. Eugene Allen of Flint spent a few days the past week here with his mother, Mrs. John

Allen Mr. and Mrs. Marvin Bowen

John McArdie of Saginaw was 12:00 noon-T Ford The Rev. Leonard Newman and Otto Look of Tawas City called on Paul Anschuetz and at 12:30 p. m.-Fe 1:00 p. m.-N 2:15 p. m.-C

home over the week-end.

4:45 p.r. .-- M p. m.---I 5:30 p. m.m.--6:15 m.---6:20 p. m.-6:30 p. m.--

endar. 2:30 Home Journal.

3:00 p. m.— 3:15 p. m.— 3:30 p. m.-3:45 p. m.---R 4:00 p. m.-Hawkins Falls. 8:00 p. m.-Waterfront.

ennessee Ernie	4:30 p. mWorld of Mr.
ennessee Enne	Sweeney.
eather Your Nest.	5.00 n m _Pinky Lee Show
father's Morris	5:00 p. m.—Pinky Lee Show. 5:30 p. m.—Howdy Doody. 6:00 p. m.—News.
Aother's Movie.	S.SO p. m. Nowy Dody.
ommunity Calen-	0:00 p. m.—News.
	6:15 p. m.—Weather Man. 6:20 p. m.—World of Sperts. 6:30 p. m.—Tales of the West 7:00 p. m.—Corliss Archer.
Homemaker's	6:20 p. mworld of sports.
	6:30 p. mTales of the west
'he Greatest Gift.	7:00 p. m.—Corliss Archer.
en's Korner.	7:00 p. m.—Corliss Archer. 7:30 p. m.—Dinah Shore. 7:45 p. m.—Musical Varieties. 8:00 p. m.—Texas Rasslin. 9:00 p. m.—Fireside Theatre. 9:30 p. m.—Circle Theatre. 10:00 p. m.—Truth or Conse
ne Man's Family.	7:45 p. m.—Musical Varieties.
en's Korner.	8:00 p. m.—Texas Rasslin.
lawkins Falls.	9:00 p. mFireside Theatre.
Cartoon Carnival.	9:30 p. mCircle Theatre.
	10:00 p. mTruth or Conse
World of Mr.	quences.
	10:30 p. m.—Channel 5 Play
odern Romances.	house.
inky Lee Show.	
Howdy Loody.	11:00 p. m.—News.
Jews.	11:10 p. m.—Sports Final. 11:15 p. m.—Goodnight Play
Weather Man.	11:15 p. m.—Goodnight Play
Vorld of Sports.	house.
'ales of the West.	12:30 a. m.—News.
ales of the West. 's A Great Life. 'ty Detective.	
ity Detective	Wednesday, March 16-
id Ceaser.	10.00 a m-Ding Dong School
	10:30 p m -Sing Along
Aedic.	10:45 a m Shelia Graham
Robert Montgom-	10:00 a. m.—Ding Dong School 10:30 p. m.—Sing Along. 10:45 a. m.—Shelia Graham. 11:00 a. m.—Morning Movie. 12:00 noon—Tennessee Erni
	12:00 a. mMorning Movie.
Channel 5 Play-	Tand Don-rennessee Lini
	Ford.
lews.	12:30 p. mFeather You
Sports Final.	Nest.
Goodnight Play-	1:00 p. m.—Talking Sense. 1:30 p. m.—Variety Time.
	1:30 p. mVariety Time.
lews.	2:15 p. mCommunity Cal
	endar.
n 15 —	2:30 p. mHomemaker
Ding Dong School.	Home Journal
Sing Along.	3:00 p. m.—The Greatest Gif 3:15 p. m.—Ken's Korner.
	3:15 p. m.—Ken's Korner.
Shelia Graham.	3:30 p. m.—One Man's Family 3:45 p. m.—Ken's Korner. 4:00 p. m.—Hawkins Falls.
Aorning Movie.	3.45 p. mKen's Korner.
l'ennessee Ernie	4.00 n m-Hawking Falls
	4:30 p. mWorld of M
-Feather Your	Swoonov
reather rour	A:45 n m Modern Romance
Mother's Movie.	4.45 p. m. Modern Romance
	5:00 p. m.—Finky Lee Show.
Community Cal-	5:30 p. m.—Superman.
**	4:45 p. m.—Modern Romance 5:00 p. m.—Pinky Lee Show 5:30 p. m.—Superman. 6:00 p. m.—News. 6:15 p. m.—Weather Man.
m.—Homemaker's	6:15 p. mWeather Man.
	6:20 p. mWorld of Sports.
The Greatest Gift.	6:30 p. mTales of the Wes
Ken's Korner.	
One Man's Family.	7:00 p. mRange Ride
Ken's Korner.	7:30 p. m.—Capt. Braddock.

THE TAWAS HERALD

beth

house

12:30 a. m.- News.

12:30 a. m.-News.

Thursday, March 17

10:30 a. m.-Sing Along.

2:15 p. m.-Community Calendar. ar.
2:30 p. m.—Homemaker's
Home Journal.
3:00 p. m.—The Greatest Gift.
3:15 p. m.—Chen's Korner.
3:30 p. m.—One Man's Family.
3:45 p. m.—Ken's Korner. 3:45 p. m.—Ken's Korner. 4:00 p. m.—Hawkins Falls. 7:15 4:15 p. m.—Cartoon Carnival. 4:30 p. m.—World of Mr Mr. Theatre. weeney 4:45 p. m.—Modern Romances. 5:60 p. m.—Pinky Lee Show. 5:30 p. m.—Rin Tin Tin. 6:00 p. m.—News. 6:15 p. m.—Weather Man. 6:20 p. m.—World of Sports. 6:30 p. m.—Tales of the West. 7:00 p. m.—Michigan Out 7:00 p. m.-Michigan Outdoors 7:30 p. m.-Dinah Shore. 7:45 p. m.—Organ Melodies. 8:00 p. m.—Chicago Wrestling. 8:30 p. m.-Justice. 9:00 p. m.-Dragnet 9:30 p. m.—Ford Theatre. 10:00 p. m.—Guy Lombardo. p. m.-Family Theatre. 10:3011:00 p. m.-News. port. 11:10 p. m.-Sports Final.

6:30 p. m.—Say It With Music. 7:00 p. m.—Big Picture 7:30 p. m.—Tex Ferguson 8:30 p. m .- Stu Erwin Show. 10:00 a. m.—Ding Dong School. 10:30 p. m.—Sing Along. 10:45 a. m.—Sheila Graham. 11:00 a. m.—Morning Movie. 9:00 p. m.—Break The Bank. 9:30 p. m.—Bishop Sheen. 10:00 p. m.—This Is Your Life. 8:00 p. m.-Big Town. 8:30 p. m.-So This Is Holly-10:30 p. m.-Life with Eliza-12:00 noon—Tennessee Ernie 9:00 p. m.-Hollywood Wrest-11:00 p. m.—News. 11:10 p. m.—Sports Final. 11:15 p. m.—Carload Sam's Play-Ford. 12:30 p. m.—Feather Your 10:00 p. m.—George Gobel. 10:30 p. m.—Hit Parade. 11:00 p. m.—Carload Sam's Nest. 1:00 p. m.—Mother's Movie. 2:15 p. m.—Community Calendar. 2:30 p. m.—Homemaker's Home Journal. 3:00 p. m.—The Greatest Gift. 3:15 p. m.—Ken's Korner. 3:30 p. m.—One Man's Family. 3:45 p. m.—Ken's Korner. 4:00 p. m.—Hawkins Falls. lavhouse 12:30 a. m.- News. 10:00 a. m .- Ding Dong School. 10:45 a. m.-Shelia Graham. 11:00 a. m.-Morning Movie. 4:00 p. m.-Hawkins Falls. 12:00 noon-Tennessee Ernie 4:15 p. m.—Cartoon Carnival. 4:30 p. m.—World of Mr Ford. 12:30 p.m.—Feather Your Nest. Mr 1:00 p. m.-Mother's Movie. Sweeney. 4:45 p. m.-Modern Romances. 5:00 p. m .- Pinky Lee Show. 5:30 p. m.-Howdy Doody. 6:00 p. m.—News. 6:15 p. m.—Weather Man. REPAR 6:20 p. m.—World of Sports. 6:30 p. m.—Tales of the West. 7:00 p. m.—Story of Milk. m.—The Telephone Storybook. 7:30 p. m.—E. Cantor Comedy 8:00 p. m.—Red Buttons. 8:30 p. m.—Life Of Riley. 9:00 p. m.—Big Story. 9:30 p. m.—Dollar A Second. -----10:00 p. m.—Cavalcade Of Sports. 10:45 p. m.—Jan Murray. 11:00 p. m.—News. 11:10 p. m.—Sports Final. 11:15 p. m.—Living Room Thea-SERVICE ON ALL MAKES 12:30 a. m.-News. ADMIRAL - DUMONT Saturday, March 19-4 MOTOROLA 1:00 p. m.—Matinee Theatre. 3:00 p. m.—NBA Basketball. TAWAS BAY TV 5:00 p. m.-Conservation Re-5:15 p. m.-Gadabout Gaddis. SALES & SERVICE 11:15 p. m.-Goodnight Play-5:30 p. m.-Ramar of the Tawas City Jungle.

6:00 p. m.-Mr. Wizard.

Friday, March 18-



THE TAWAS HERALD



## **HOMES** and **COTTAGES**

New Log Cottage at Bass Lake. Good Fishing. This is a good buy. PRICE: \$2,200.00 CASH. Lake Front Cottage with 45 ft.

frontage. Located in Tawas City. PRICE: \$9,000.00. Terms. 2-Cottages at Long Lake. 2-Bedrooms. Furnished.

PRICE: \$3,500.00 Each. Terms. 4-Room Cottage with 2-Bedrooms. fireplace, copper screened porch. Located at Butler Heights Sub. PRICE: \$4,800.00.

2-Bedroom Knotty Cedar lined Cottage at Long Lake. Includes a boat and some furniture. PRICE: \$4,750.00.

2-Bedroom Cottage completely furnished at Indian Lake. Very nice

PRICE: \$3,000.00. Terms. 2-Bedroom Cottage with Bath. Nice Lot. Easement to lake. Garage. Located in East Tawas. PRICE:: \$4,500.00. Terms.

2-Bedroom new Cottage on Little Long Lake. Nice lot. PRICE: \$5,000.00. Terms. Cottage with 11 lots. Located at

Ottawas Beach. Good buy. PRICE: \$25,000.00. Terms 2-Bedroom Cottage. Furnished, Tile

floors. Very lovely. PRICE: \$3,800.00. Terms. Hunting Cottage with 2 lots. Ease-

ment to River. Located at Tawas City. PRICE: \$2,500.00. Stone Cottage on the Lake. This

is a beautiful cottage. Located in Tawas City. PRICE: \$7,500.00. Terms. 2-Bedroom Lake Front Cottage.

50 ft. frontage. Furniture included. Also garage and sunporch: PRICE: \$8,500.00. Terms. 4-Room Cottage, all furnished. Located just outside of Tawas. Good buy. PRICE: \$2,800.00. Terms.

Cabin with acre of land. Located near Glennie. PRICE: \$1,000.00 3-Room Cottage. 2-Bedrooms, furnished. Located at Footsite. PRICE: \$2,200.00. Cash.

2-Bedroom Cottage completely furnished. Block construction. Located at Ottawas Beach. PRICE: \$7,000.00.

Nice new Cabin. 2-Bedrooms. Everything new. Lot 50x100. PRICE: \$4,200.00. Terms.

Very lovely cottage on Lake Huron. Located in Tawas City. PRICE: \$4,500.00. Terms.

Beautiful Log Constructed Cottage at Avalon Beach. 3 or 4 Bedrooms. Beautiful frontage. Also has a guest house.

Large Home <sup>1</sup>/<sub>2</sub> block from city school at Hale, Mich. Strictly modern. This is an excellent buy. PRICE: \$5,000.00. Terms. New 3-Bedroom Home. Plastered

walls, hardwood floors, full bath. Located in Tawas City. PRICE: \$9,000.00. Terms. 2-Room Cottage with sleeping loft

cated at Van Ettan Lake. PRICE: \$5,500.00, Terms. 2-Bedroom Home with basement. Full bath, fireplace. Outside of city

PRICE: \$36,000.00. Terms. limits. PRICE: \$5,500.00. Terms. 3-Bedroom Home in East Tawas. corner lot. Extra acreage can Lot 60x220. PRICE: \$8,500.00. Terms. formation contact this office.

Large 4-Bedroom Home located south of Tawas City. 2-car garage. Full basement. 120 ft. of white sand beach. PRICE: \$18,500.00. Terms. 3-Bedroom Home. 3 pc. bath. Lot 66x132. East Tawas.

PRICE: \$7,500.00. Cash. 3-Bedroom Home on corner lot in East Tawas. Basement, garage, oil furnace: PRICE: \$9,500.00. Terms.

2-Bedroom Home with Easement for sale or lease. Good location south to Lake. All insulated. of for price and further information. PRICE: \$6,000.00. Terms.

Partly furnished summer home. 3-bedrooms. 66 ft. Lake frontage, Also 7 lots. Excellent location in Tawas City. Also has year 'round white sand beach. home. PRICE: \$14,600.00. Terms. PRICE: \$12,000.00. Terms.

New 3-Bedroom Home. Hardwood floors. Basement. 3 pc. bath. Block Year 'round business. 60 ft. Lake construction. Large lot. Oscoda. PRICE: \$12,000.00. Terms. frontage. Excellent location. PRICE: \$35,000.00. Terms.

Very beautiful large home suitable and in excellent location. Contact for doctor's home and office. Also this office for price and other inhas 4 nice cabin rentals. Exceptionally well kept. Must be seen to be formation. appreciated. PRICE: \$32,500.00. Terms. and 3 lots. Excellent location Tawas City.

Home in East Tawas. This is a good buy. PRICE: \$3,500.00. Cash. 2-Bedroom year 'round home at Footsite. Insulated. Full bath. PRICE: \$5,200.00. Terms.

Lovely Lake Front Cottage. Also nice cement block home. Wonderful buy. PRICE: \$20,000.00. Terms. Small 2-bedroom Home in Tawas City. Oil heat. Very nice.

PRICE: \$5,000.00. Terms. 3-Bedroom Modern Home in East ment. Inventory extra. Excellent buy. Tawas. Not finished. 3 lots. Shade trees. PRICE: \$5,500.00. Terms. Modern 2-Bedroom Home. Inand bath. Completely furnished. In

sulated, furnished. Knotty pine throughout. Easement to Lake. In East Tawas. PRICE: \$4,950.00. Terms.

1-Bedroom Home in Tawas City. Lot 60x120. This is a good buy. PRICE: \$4,000.00. Terms.

tact this office for price and other Beautiful large Home in Glennie, information. Michigan. Can be used for home or

Bowling Alley located south of Store Building at Long Lake. Size Tawas City. New building, fully 36x40. Ground Tank goes with propequipped: 8 new Brunswick alleys. Good buy. PRICE: \$38,000.00 Terms. erty. PRICE: \$6,800.00. Cash.

Store and Home. Located on

PRICE: \$46,000.00. Terms.

PRICE: \$15,000.00. Terms.

Good location in Tawas City.

2 Stores-4 Rentals. 2 large Cot-

Hotel with 10-Rooms and 3 Baths

Tawas City. Contact this office

Bar and Home. Class C. License.

Elevator Setup doing fine business

Restaurant with 2-Bedroom Home

New Store Building at Whitte-more. Cement Block. Furnace in

building, but not set up. This is a good buy. PRICE: \$8,500.00. Terms.

Grocery Store. Cinder block. Al-so 2-bedroom Cottage. Extra cabins

Bar with License and all Equip-

Hotel at Glennie with 10 rooms

Hardware Store doing fine bus-

iness and in excellent location. Con-

Lake Frontage with strictly m

the center of hunting land and fish-

can be added. Located in Oscoda.

PRICE: \$25,000.00. Terms.

PRICE: \$13,000.00. Terms.

PRICE: \$45,000.00. Terms.

In good location.

grounds.

Modern Restaurant in excellent lo-Trailer Court with 19 Trailers location. Seats 58. Has 2-bedroom livcated in Detroit, Michigan. Also a ing quarters and also 2 bedrooms small tenants rental office.

that rent out with private entrance. PRICE \$8,000.00. Terms. Will trade. PRICE: \$35,000.00. Terms. Garage and Home in Oscoda. Ga-Pool Room with 4 tables. Also resrage is fully equipped and stocked and has radiator shop. Home has 2-bedrooms and some furnishings. taurant and counter. Excellent lo-cation. Doing good business. PRICE: \$12,000.00. Terms.

Gas Station and Garage just outside Bay City. Excellent location. be Doing good business. Also 2 homes. purchased. For price and other in-

2 acres land. PRICE: \$32,500.00. Terms. Boat and Canoe Business plus a

tages with 2-bedroom modern Home. modern Home. Contact this office for Excellent buy. Located on US-23 north of East Tawas. price. Good location. Grocery Store, Gas Station, Home and Cottages. Wonderful oppor-tunity. Located in East Tawas. Restaurant complete with fixtures. Counter, Seats 18. Gas Furnace.

PRICE: \$35,000.00. Terms. Gas Station and Diner. Seats 56. Doing wonderful business and good location. PRICE: \$75,000.00. Terms.

Building 12x24 with an Ell 12x12. Can be used for Business or Res-Drive-In complete with equipment. Midential. South of Tawas City. PRICE: \$5,000.00. Terms.

Large business block in the heart of the city. Property is on a corner lot. PRICE: \$38,000.00. Terms. Bowling Alley in excellent location. 10 Brunswick Alleys, fully equipped. Also Dairy Bar fully equipped. PRICE: \$65,000.00. Terms.

11/2 story Brick Building on corner lot.  $\frac{1}{2}$  acre of land. Located in Prescott, Michigan. Good buy.

PRICE: \$2,800.00. Terms. Cottage Resort on Indian River. 4 Furnished Rentals. Modern Home

and Apartment. Excellent location. Doing fine business. PRICE: \$33,500.00. Terms. Store Building 27x45. Frontage

150x155 ft. Fixtures included. Everything new: This is a good buy. PRICE: \$35,000.00. Terms. Store with 3 rentals. Home

Lake Frontage. Runs from US-23 to Lake. Excellent location. PRICE: \$35,000.00. Terms. Garage, Beauty Shop and Grocery

Store. 187 ft. frontage. Located in PRICE: \$1,000.00. Prescott, Michigan. Excellent buy. PRICE: \$22,000.00. Terms. Boat and Bait Business, cabins, Sporting Goods on AuSable River.

Excellent opportunity. PRICE: \$22,500.00. Terms. Apartment House. For further information regarding rentals, fur-nishings, etc., contact this office.

#### RESORTS MOTELS and

Tawas City.

the lake.

Terms.

formation.

contact this office.

also on the highway.

8 Motels and 4 Cottages.

PRICE: \$45,000.00. Terms.

PRICE: \$28,000.00. Terms.

Modern. 143 ft. Frontage on Lake Huron. With building that can be

made into home. Located south of

Resort with Lake Frontage located

4 Rentals and Nice Home. Located

on US-23 north of Oscoda. for fur-

ther information on this property

5 Very nice Modern Cottages Nice Home with 5 Cottages. Lo-cated south of Tawas City. Runs from Lake Huron with 200 ft. with a year 'round Home. 40 ft. Lake Frontage. Log constructed. Located in East Tawas. frontage on road. PRICE: \$25,000.00. Terms. PRICE: \$38,000.00. Terms.

1 4-Bedroom Cottage with 2 Porchs and big fireplace plus another one 1-bedroom home. 2 Boats. Beautiful pines and Lake frontage. Located in Oscoda.

PRICE: \$9,000.00. Terms. House with 10 Acres of Land. Garage and Utility combined. 4 lots with 2 lots on the lake. Public easement to the water. Located at Bass Lake. PRICE: \$4,900.00. Terms. 5 Cabins with modern Home and

Garage. Excellent location in Tawas City. Cabins all furnished. Block and frame construction. This is a good buy. PRICE: \$28,000.00. Terms.

4 Lots with Home and 3 Rentals. All furnished. Easement to the lake. Located in Oscoda.

PRICE: \$24,000.00. Terms. Large Home with rooms for rent. Also cottage and garage. 100 ft. Lake Frontage 450 ft. deep to US-23.

PRICE: \$27,500.00. Terms. Resort. Large modern Home with year 'round rental homes. Completely furnished and fully electrically equipped. Most beautiful grounds located on Lake Huron. This must be seen to be appreciated. PRICE: \$50,000.00. Terms.

A Semi-Modern Home with Rentals located on US-23 in Tawas City. Also gift shop. Also an extra lot with 80 ft. lake frontage. Excellent location.

8 Lots in Tawas City. PRICE: 7 Lots at \$400.00.

Low Terms. Lot from Highway to Bay. 60. ft.

frontage and runs into Bay as far as necessary to build. PRICE: \$6.000.00. Terms. 15 Acres of Vacant Property in

Baldwin Township.

Vacant Lot south of Tawas City. 50 ft. in back, 60 ft. in front.. 692 feet deep. Room for 2 homes. PRICE: \$1,800.00. Terms.

Vacant property at Greenbush. PRICE: \$1,200.00. Cash.

2 lots in East Tawas. Good location. PRICE: \$800.00 each lot.

Vacant Lake Front Lot with white sand beach. Located north of Oscoda. PRICE: \$2,500.00. Terms. Vacant Lot 50x300 on Crescent Beach. Beautiful Lot.

Vacant Lot at Ottawas Beach.

PRICE: \$1,800.00. Lake Front Lot-located south of Tawas City. PRICE: \$1,500.00. Vacant Lots on US-23 between East Tawas and Oscoda. Contact this office for price and further information.

2 Vacant Lots in Tawas City. PRICE: \$1,000.00.

40 Acres of Vacant Property. Contact this office for price and further information.

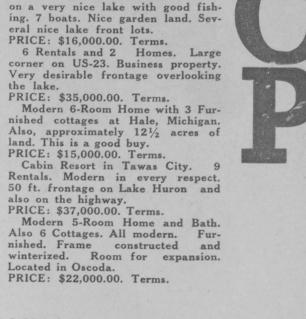
8 Lots near Bass Lake. Contact

Hunting Land with House. About

this office for price and other in-

location. PRICE: \$1,000.00.

Vacant Lot in Tawas City. Good



Located in Oscoda. VACANI

1 Lot at \$500.00.

PRICE: \$13,000.00. Terms. 2-Bedroom very lovely log constructed Cottage. Located at Tawas Lake, Furnished. PRICE: \$10,500.00. Terms.

Hunting Cabin with 250 ft. frontage. Size 12x18. Very good hunting and fishing. Located in Greenbush. PRICE: \$1,400.00. Terms. Very beautiful Lake Front Cottage. Located at Huron Oaks. PRICE: \$25,000.00. Terms.

2-Bedroom Cement Block Home. Bath, fireplace, new home, easement to Lake. PRICE: \$6,000.00. Terms.

Modern 2-Bedroom Home. 125 ft. frontage on Blacktop in Tawas City. PRICE: \$8,500.00. Terms. 2-Bedroom Modern Home with bath. Most furniture included. Completely insulated. 280 ft. frontage. Located in East Tawas.

PRICE: \$6,500.00. Terms. 3-Bedroom Home in East Tawas. Garage. Large Beautiful Lot. PRICE: \$5,500.00. Terms. 2-Bedroom Home with 2 acres of Hardwood floors. Also includes 55

Located on US-23. PRICE: \$5,500.00. Terms. 1-Bedroom Home in Tawas City. was. PRICE: \$11,500.00. Cash. Space Heater, blinds, draperies, water heater included.

PRICE: \$5,500.00. Terms.

home and business. Excellent buy. PRICE: \$16,000.00. Terms. 2-Bedroom Home. Split log. Completely furnished. Lot 95x60x140 ft.

deep. Nicely landscaped. Located in East Tawas. PRICE: \$4,000.00. Terms. Lovely 2-Bedroom Home on US-23.

Strictly modern. Full basement. PRICE: \$8,500.00. Terms. 2-Bedroom Home with Garage located on US-23. Lot is 50x990.

PRICE: \$8,500.00. Home. 4 rooms and bath downstairs. 3-Bedrooms and bath upstars. Corner lot in East Tawas.

PRICE: \$6,500.00. Terms. New Ranch Type Home. 4 rooms and bath downstairs. Upstairs un-finished. About one mile from city limits. PRICE: \$13,500.00. Cash. 2 Bedroom Home with bath. In-sulated.. Not quite finished. All

knotty pine. Located near Tawas Lake. PRICE: \$3,900.00. Terms. 3 Bedroom Home. 2-car Garage.

land. Furnished. This is a good buy. acres. PRICE: \$22,500.00. Terms. 3 Bedroom Home with 2-car Garage. Excellent location in East Ta-

> 2 Bedroom Modern Home at Sand Lake. Lovely floors and cupboards. Full bath. PRICE: \$7,200.00.

### FARMS 80 Acre Farm with 3-Bedroom Home. Good land. 60 Acres working

26 Acre Farm with 6-Room modern Home. Full bath, full basement. Also barn, chicken coop, shed and Granary. PRICE: \$9,500.00. Terms. 80 Acre Farm in AuGres with Home. Barn, chicken coop, Granary. This is good farming land. PRICE: \$16,000.00. Terms.

160 Acre Farm with 4 Bedroom Home. Also Silo, Granary, Machine Shed, Corn Crib and 2-car Garage. One of the 3 Best Farms in this vicinity PRICE: \$20,000.00. Terms.

80 Acres in good location. Includes House, Barn, Chicken Coop This is a good buy. and Pigpen. PRICE: \$9,000.00. Terms.

Small Farm. 10 Acres with 7-room Home. Good well. Good water. Property has fruit trees thereon. PRICE: Contact this office.

**Tawas City** 

ern home. Wonderful location for business. PRICE: \$25,000.00. Terms.

PRICE: \$8,500.00. Cash.

Service Station and Home. Good location. Contact this office for price and other information.

Large Home in Glennie, Michigan. Can be used for doctor and small

hospital: Ideal for hunting lodge. Good buy. PRICE: \$16,000.00. Low Terms.

### HOMES and COTTAGES

1 Bedroom Home on Lake with 4-Lots. Basement. All insulated. Oil basement. All copper plumbing. Hot heat. PRICE: \$14,500.00. Terms. air furnace. A very good buy. 2-Bedroom Home. Furnished. PRICE: \$7,500.00. Terms. Fireplace. Beautiful landscaping. South of Tawas City. Tawas City. Also 3 extra lots. This is an excellent buy. Near Catholic School. PRICE: \$12,500.00. Terms. PRICE: \$10,000.00. Terms.

2-Bedroom Home with Garage at East Tawas, Insulated. PRICE: \$9,500.00. Terms.

7-Room Home. 4-bedrooms, 2-car garage. Stove heat. Located in East Tawas. PRICE: \$6,000.00. Terms. 16-Room Home in Harrisville.

This is an excellent buy. PRICE: \$23,500.00. Terms.

2-Bedroom Home with Sleeping Porch located at Tawas Point. Garage, Easement to lake. All insulated. PRICE: \$6,800.00. Terms.

2-Bedroom Home on US-23. Not finished. Size of lot 50x250. Very nice. PRICE: \$5,000.00. Cash. 3-Room and Kitchenette Cottage

with 5 lots. 100 ft. Lake frontage. Located at Van Ettan Lake. PRICE: \$7,500.00. Terms.

Modern 2-Bedroom Home with River frontage on Huron River in S. Rockwood, Michigan. Very lovely. Excellent buy. PRICE: \$11,500.00. Terms.

3-Bedroom year 'round Home. Completely insulated. Lot 50x658. Just outside city limits.

3-Bedroom Home with bath on stoker furnace, fireplace, sun porch, large corner lot in East Tawas. Exhard wood floors. Located on Otcellent location.

1-Bedroom Home and Garage in

PRICE: \$4.000.00. Terms.

Deep well, beautiful shaded lot. Located on US-23. PRICE: \$4,000.00. Easy Terms.

> WILL BE ADVERTISED EVERY LISTING

month.

PRICE: \$25,000.00. Terms.

6-Bedroom Home on Corner Lot in

2-Bedroom Home in East Tawas.

2-Bedroom Income Home: Com-

pletely insulated. Has apt. for liv-

a retired couple. Located on US-23.

2-Bedroom Home in Tawas City. Garage attached. All knotty pine. All

1-Bedroom Home with enclosed

Home 16x30. Garage 16x26. Has

Home-2 bedrooms, full basement,

sleeping porch. Insulated. All fur-nished. Located in East Tawas.

woodshed, chicken coop and pig-

pen. Located 3 miles from Tawas

Basement. Some furniture.

PRICE: \$11,500.00. Terms.

PRICE: \$14,000.00. Terms.

insulated. Oil heating stove.

PRICE: \$9,000.00. Terms.

PRICE: \$5,000.00. Terms.

City. PRICE: \$3,000.00.

PRICE: \$8,000.00.

appreciated.

55 Acres of Vacant Property. Located just outside city limits. PRICE: \$15,000.00. Terms.

Vacant Lot with 50 ft. frontage and 200 ft. deep. Easement to lake. PRICE. \$650.00. Cash. 2 Business Lots on US-23 in Au-

Gres, Michigan. PRICE: \$3,500.00. Terms.

Vacant property with stream 100 from property. Heavily wooded 4-Room Home in East Tawas. Full '40' with very large timber.

PRICE: \$7,000.00. 1 Lot 80x132. Easement to Lake. Located north of Oscoda.

PRICE: \$1,200.00. Terms. 120 ft. Lake Frontage from US-23 to the Lake. This property has riparian rights.

PRICE: \$100.00 per foot. Nice Lot from Highway to Lake. Located south of Greenbush. PRICE: \$1,650.00. Cash.

Home. Log building. Large 1-car garage. Oil heat. Must be seen to be Lot in East Tawas. Lots of trees on this lot. PRICE: \$800.00. Cash.

River Frontage in Oscoda, Mich-igan. Contact this office for price and other information. 7 Lots in Tawas City. This is in-

ing quarters. A very lovely place for dustrial property. PRICE: \$1,500.00. Cash.

14 lots in Tawas City. This is all od high land.

PRICE: \$6,500.00. Terms. Lots north of East Tawas. 3 lots have US-23 frontage. For price and other information contact this office.

2-Bedroom Home at Ottawas Beach. Very good buy. PRICE: \$11,000.00. Terms. Business Property with Lake Frontage in Tawas City. 60 ft. on Highway. Good buy for motel site. PRICE: \$13,000.00. Terms.

A lot and one-half with 90 ft. of frontage. Goes from the Lake to US-23. Good location.

PRICE: \$6,300.00. Terms. Vacant Lot 50x800 ft. deep. Located north of East Tawas.

PRICE: \$1,200.00. Terms. 200 ft. Blacktop Frontage. Property is 600 ft. deep. Will sell all or part. PRICE: \$1,500.00. Terms.

tawas Beach. PRICE: \$7,500.00. Terms: \$1,200 Down. \$55.00 per Vacant Lot in Tawas City. PRICE: \$800.00. Three Room Home. Full basement.

280 ft. Lake Frontage. This property also has a new modern Home. This is a good buy. PRICE: \$25,000.00. Terms.

Michigan. PRICE: \$1,500.00. Cash. Vacant Property on Mclvor Road.

3 miles out of City Limits. PRICE: \$20,000.00. Vacant Lot 130x66. Has city water. sewer. Located in East Tawas. PRICE: \$1,000.00. Terms. 4 Lots located south of Tawas City. This property also has a block building in deteriorated condition. PRICE: \$1,800.00. Terms.

3 Lots at Ottawas Beach. Each lot has 50 ft. frontage. PRICE: \$425.00 per lot.

9 Lots on Ottawas Beach. PRICE: \$400.00. each lot.

Vacant Property in Iosco County. Contact this office for price and other information.

Lots at Van Ettan Lake. Contact this office for price and further information.

80 Acres of Vacant Farm Land on Townline Road. PRICE: \$2,000.00. Terms.

4 Vacant Lots in Tawas City. PRICE: \$1,200.00 Cash. 80 Acres Hunting or Pasture Land. Good soil. Good deer hunting. Near Whittemore.

PRICE: \$2,500.00. Terms. 3 lots located north of East Ta-

was. PRICE: \$500.00. per lot. Cash. 3 Vacant Lots on South Shore of Houghton Lake. Size 40x80.

PRICE: \$4,500 00. Terms. Business Lot on US-23. Size 103x 400. South of Tawas City. PRICE: \$800.00. Cash.

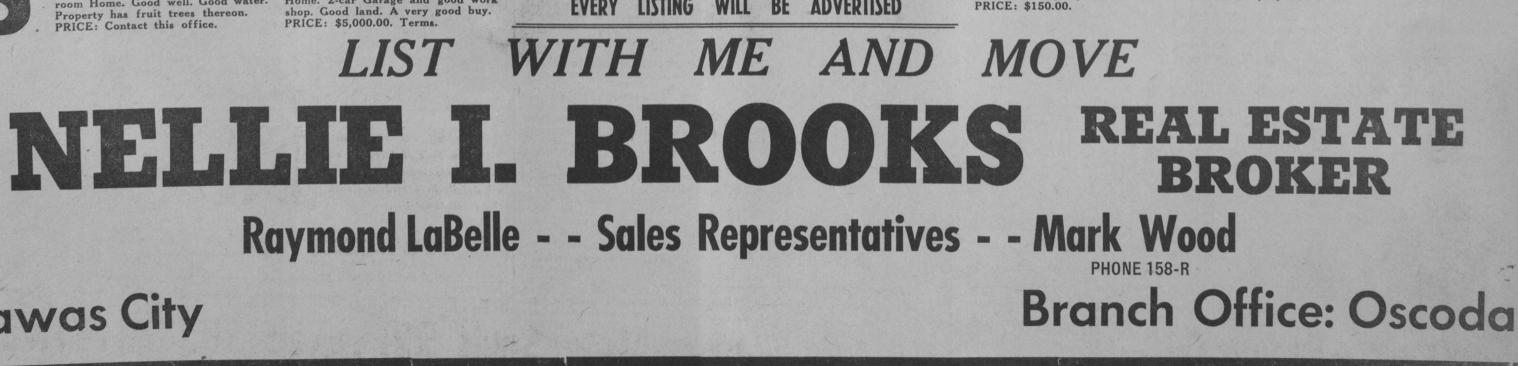
2 Vacant Lots on AuSable Point Beach between Tawas and Oscoda. PRICE: \$10.00 per ft. Lots at Tawas Lake. Contact this

office for price and other information. 200 ft. River Frontage in Tawas

City. PRICE: \$1,000.00. Vacant Property at Tawas Lake. Has 2 Easements to Lake.

PRICE: \$6,500.00. Terms. 440 Acres of Hunting Land. Au-Gres River goes through part of this property. PRICE: \$85.00 per acre. 287 Acres of good Hunting Land.

40 Acres on US-23 in AuGres, Located in Arenac County. Timber thereon is very good and large. PRICE: \$19,000.00. Cash.



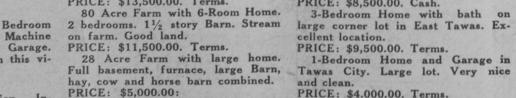
PRICE: \$8,500.00. Cash. PRICE: \$9,500.00. Terms.

and clean. 87 Acre Farm with 2 Homes. One

2-Bedroom Home with an acre of land. About 4 miles out of Tawas Home is new. Some stock and equip-City. PRICE: \$3,400.00. Terms.

PRICE: \$15,000.00. Terms. 40 Acres Land and 2-Bedroom Home. 2-car Garage and good work

shop. Good land. A very good buy.



ment included.

#### field. Good location. PRICE: \$6,000.00. Terms. Farm at Twining. 80 Acres and 40 Acre for Pasture Land. Creek through property. Flowing well. Brick house. PRICE: \$13,500.00. Terms.

THE TAWAS HERALD

STE DOL DOLLA ST bood beauting ERNA **Legal Notices Legal Notices** Legal Notices **Legal Notices** FOR SALE--Misc. Notice RECONVEYANCE NOTICE STATE OF MICHIGAN STATE OF MICHIGAN NOTICE-Will owner of License ELECTION NOTICE In the Circuit Court for the To the Owner or Owners of any and all interests in or Liens upon the Lands FOR SALE—Girl's spring coat, size 6X. Small check. \$5.00 Phone 729. 10-1-b No. XC-4522 please stop at earliest convenience. 10-1-p CITY OF TAWAS CITY


· IN CHANCERY

10-1-b earliest convenience.

FOR SALE—OAK, 1 inch lum-ber or 2 inch plank, various grades or mill run. Large volume

GUARANTEED- Watch repairing.





CITY OF TAWAS CITY COUNTY OF IOSCO.

MICHIGAN

In the Probate Court for the County of Iosco. In the Matter of the Estate of Otto E. Peck, Deceased. ORDER FOR PUBLICATION

IN CHANCERY Jesse L. Shellenbarger and El-vira Shellenbarger, his wife, Plaintiffs, vs.

tered mail, return receipt de-manded, at least fourteen (14)

unknown, and that the names of land.





Edgar Faure took over the reins of the French government in Paris after winning approval as premier from the national as-sembly. The 46-year-old Faure, who was finance minister and later foreign minister in the Mendes-France cabinet, is shown talking to newsmen after a visit with President Coty. A Radical Socialist like the ousted Mendes-France, Faure once held the premiership for 40 days in 1952.



# FARM EVENTS

<text><text><text><text><text><text><text><text><text><text><text><text><text><text>



A Pasteurized Process Cheese Spread

Of the 26,477 farmers, a total of 15,787 have developed con-servation plans and rotations as-sisted by SCS technicians to provide the maximum amount of proper cropping while maintain-ing and improving the land and

spring. Graydon Blank, extension sheep specialist at Michigan State College, says the symptoms of lambing paralysis are easy to of lambing paralysis are easy to sible, but the treatment or cure is not always effective. In the early stages lambing paralysis or pregnancy disease, ship. Mallen Schreiber and wife to Sheriff Ivan O'Farrell today an-nounced that the losco County Sheriff Department is cooperating with the Michigan State Safety Commission, under the leadership of the department of state, in ap state-wide public education pro-state-wide public education pro-

In the early stages lambing paralysis or pregnancy disease, as it is sometimes known, the ewes are less active than the rest of the department of state, in a state-wide public education program on driver licensing. Donald G. Smith et al to Ned E. Nolan and wife, Lots in Iosco Heights Subdivision. Herbert G. Reber and wife to become weak, they are stiff and down. Herbert G. Reber and wife to become weak, they are stiff and down. Herbert G. Reber and wife to become weak, they are stiff and down. Herbert G. Reber and wife to become weak, they are stiff and down. Herbert G. Reber and wife to become weak, they are stiff and down. Herbert G. Reber and wife to become weak, they are stiff and they like to stand state. Lots 1 to 7, Block II, Iosco Heights Subdivision. Alexander Ryle and wife to James A. Huntley and wife to James A. Huntley and wife to Parcel in NW¼ of NW¼ Section I5, T22N R6E, Grant Township. Phillip A. Watts and wife to the disease gets worse, the ewes can't get up and they like with their head turned to one side. Other symptoms are rapid

the disease gets worse, the ewes can't get up and they lie with their head turned to one side. Other symptoms are rapid breathing, blindness, and grind-ing of the teeth. Lambing paralysis develops when the ewe fails to get enough good quality feed for herself and the unborn lamb. Farmers will soon be facing NE<sup>1</sup>/4 Section 29, T22N R6E, Grant Township. Joseph D. Clement and wife, Lot 18 of Quiet Acres Subdivision. Lonald G. Farrant and wife to herself and the unborn lamb. Farmers will soon be facing

Farmers will soon be facing the big gamble: Whether to plant early or late.

THE TAWAS HERALD

# **REAL ESTATE TRANSFERS**

### Wednesday, March 30-Open

ship. Allen Schreiber and wife to

have earned the privilege of driving," the sheriff continued. Sheriff O'Farrell pointed out

HDA NOTES ANNUAL TAX SALE By Dorothy Scott Home Demonstration Agent

#### STATE OF MICHIGAN

#### IN THE CIRCUIT COURT FOR THE COUNTY OF IOSCO IN CHANCERY

In the Matter of the Petition of Victor Targonski, Auditor General of the State of Michigan, for and in behalf of said State, for the sale of

**ALABASTER TOWNSHIP Town No. 21 North Range No. 7 East That part of Govt Lot 1 lying E of US 23 Hwy &** N of a line com at a pt on the shore of Lake Huron N 28° 15' E 150 ft from the NE cor of Wallace Clark's Bayshore Sub th W on a line parallel with the N line of sd Sub to the W line of Govt Lot 1 exc a par of land com at the int of the E line of US 23 Hwy with the W Sec line the Ply 150 ft the N'ly 150 ft th W to the NW cor th S to POB

parcel of rand, and that such tails be solid ign the amounts so claimed by the State of Michigan. It is ordered that said petition will be brough in for hearing and decree at the March term of this Court, to be held at Tawas City in the Courty of losco, State of Michigan, on the 22nd day of that day, and that all persons interested in such lands or any part thereof, desiring to contest the lien claimed thereon by the State of Michigan, for such taxes, interest and charges, or any part thereof, shall appear in said Court, and file with the clerk thereof their objections thereto or or before the first day of the term of this Court above mentioned, and that in default thereof the same will be taken as confessed and a decree over will be taken as determined by such decree, on the first Tuesday in May thereafter, beginning at 0 o'clock a. m. on said day, or on the day of var-parcel thereof, at the office of the County Treas-urer, or at such convenient place as shall be selected by him at the county seat of the County Treas-urer, or at such convenient place as shall be and there made will be a public sale, and each and ever parcel described in the decree shall be separately

and there made will be a public sale, and each parcel described in the decree shall be separately exposed for sale for the total taxes, interest and N 50 ft of S 520 ft of Govt Lot 2 W of US top until after the pie is removed from the freezer. charges, and the sale shall be made to the person paying the full amount charged against such parcel, and accepting a conveyance of the smallest undivided fee simple interest therein; or, if no person will pay the taxes and charges and take a conveyance of less than the entire thereof, then

the whole parcel shall be offered and sold. If any Lake Huron H parcel of land cannot be sold for taxes, interest Lot 58 exc E'ly 100 ft

and charges, such parcel shall be passed over for Lot 60 the time being, and shall, on the succeeding day, Lot 66or before the close of the sale, be reoffered, and if, N½ of Out Lot B on such second offer, or during such sale, the same cannot be sold for the amount aforesaid, the County Treasurer shall bid off the same in the County Treasurer shall bid off the same in the name of the State. Witness the Hon. Herman Dehnke, Judge, and the seal of said Circuit Court of Iosco County this 12th day of January A.D. 1955.

Countersigned,

George A. Prescott, Clerk.

IN THE CIRCUIT COURT FOR THE COUNTY

In the Matter of the Petition of Victor Targonski Auditor General of the State of Michigan, for and in behalf of said State, for the sale of cer-tain lands for taxes assessed thereon. in Chancery:

HERMAN DEHNKE, Circuit Judge.

STATE OF MICHIGAN

OF IOSCO IN CHANCERY

on E R-W of Lake St 150 ft to POB 3 Part of Lot 5 beg 918 ft N of the int of US-23 &

the S1/2 of Out Lot B

E 60 ft to POB

tain lands for taxes assessed thereon. To the Circuit Court for the County of Iosco, Chancery:

Years for Total of Taxes Which Interest and Delinquent Charges Due From To In Said Years S & V Inclusive Dollars Cont

ALABASTER TOWNSHIP

SCHEDULE "A

TAXES OF 1952 AND PRIOR YEARS

1952

1952

1952

1952

1952

1952

1952

1952

1952

1952

32.26

21.79

4.02

4.02 26.88 21.79

11

Supervisor's Plat of Wallace Clark's

Bayshore Subdivision

Lake Huron Beach Subdivision

AuSABLE TOWNSHIP

Part of Govt Lot 5 bd on the N by the S line of Loud, Gay & Co's 2nd Add to the Village of Oscoda, on the W by the E line of Lake St & E-R-W line of US-23, on the S by the S line of Govt

Lot 5, & on the E by Lake Huron, exc beg 121 ft S of the SW cor of Lot 12 Blk 8, th E 150 ft, th S 36.5 ft, th S  $53^{\circ}$  15' W 88.1 ft, th S  $36^{\circ}$  45' E 200 ft, th S  $53^{\circ}$  15' W 100 ft to US-23 R-W, th N  $36^{\circ}$ 45' W 200 ft to the cor of US-23 & Lake St, th N

3



Years for Which Delinquent From To No K Years for Interest at Charges I In Said Ye Dollars Ce

Description or Parcel

AuSABLE TOWNSHIP Map of the Village of Oscoda A par of land beg at the SE cor of Lot 19 th along W line of State St to the NE cor of Blk Loud, Gay & Co's Add to the Village of Osco th W along said N line of E bank of AuSak River th N'ly along river to S line of Blk 19 th to POB 19 1952 Map of Pierces Subdivision 6 1952 1952 Lot 4 Horace D. Stockman's Addition to the Village of AuSable J 1952 Lots 1-2 Plat of Whittemore's Addition to the Village of AuSable 6-7 31 1952 Lots 6-7 AuSable Heights 1952 Lot 179 
 AuSable Point Beach No. 2

 Lots 121-122-123
 1952

 AuSable Point Beach No. 3
 1952

 Lots 38-39-40-41-42-43-44-45-46-49-50-51-52
 1952
 1952 Huron Pine Beach C Lake Huron Waters 1952 Lot 13 N'ly 50 ft of Lot 1 1 Lot 8 1 Lots 10-11 2 1952 1952 1952 1952 Lots 1-2-3-4

Lots 10-11 2 1352 11 Lots 1-2.-4 3 1952 31 Plat of Mead's Landing Lot 3 1952 51 BALDWIN TOWNSHIP Town No. 22 North Range No. 8 East SE<sup>1</sup>/<sub>4</sub> of SE<sup>1</sup>/<sub>4</sub> 15 40 1952 6 NE<sup>1</sup>/<sub>4</sub> of NW<sup>1</sup>/<sub>4</sub> 16 40 1952 6 SW<sup>1</sup>/<sub>2</sub> of NW<sup>1</sup>/<sub>4</sub> 16 40 1952 16 SW<sup>1</sup>/<sub>2</sub> of NW<sup>1</sup>/<sub>4</sub> of NW<sup>1</sup>/<sub>4</sub> exc beg at the NW S cor, th S 20 rds, th E 26 rds M or L to the cen Monument Road, th NW along road 23 rds M or to the N Sec line, th W 8 rds 10 ft to POB 19 18 1952 12 SW<sup>1</sup>/<sub>4</sub> of SW<sup>1</sup>/<sub>4</sub> exc par in NW cor 209 ft E & W 418 ft N & S & exc beg on W line 418 ft S of N or of sd 40 A, th S along the W line thereof 10 h E parallel to N line thereof 209 ft th el to W line 104.5 ft th W parallel to N lii to beg 19 1952 16. Town No. 22 North Bange No. 9 East

 
 19
 1952
 16

 Town No. 22 North Range No. 9 East
 6
 7
 10
 7
 10
 7
 10
 7
 10
 7
 10
 7
 10
 7
 10
 7
 10
 7
 10
 7
 10
 7
 10
 7
 10
 7
 10
 7
 10
 7
 10
 7
 10
 7
 10
 7
 10
 7
 10
 7
 10
 7
 10
 7
 10
 7
 10
 7
 10
 7
 10
 7
 10
 7
 10
 7
 10
 7
 10
 7
 10
 7
 10
 7
 10
 7
 10
 7
 10
 7
 10
 7
 10
 7
 10
 7
 10
 7
 10
 7
 10
 7
 10
 10
 10
 10
 10
 10
 10
 10
 10
 10
 10
 10
 <th10</th>
 <th10</th>
 <th10</th>
 19 1952 1952

Crescent Bea	ch Subdi	vision	
Blk			
Lot 7		1952	22.93
Lot 74		1952	22.93
First Addition to Hu	ron Shor	re Subdivi	sion
Lot 1 D		1952	4.58
Huron Shore H	<b>Iills Sub</b>	division	
Lot 54 & N <sup>1/2</sup> of Lot 55		1952	16.81
Lots 56 & 57		1952	62.71
Lake Huron A	cres Sub	division	
Lot 2		1952	4.58
Lubaway's	Subdivis	sion	
Lot 18 3		1952	4.58
Lot 19 3		1952	4.58
Ottawas Beau	ch Subdi	vision	
(Lots 28 & 29 & 30 6		1952	62.71
Lots 7 to 15 incl 7		1952	25.98
Lot 27 7		1952	4.58
Supervisor's Plat	of L. E	. Douglas	
Sunrise S			
Lot 9		1952	29.04
BURLEIGH	TOWNS	SHIP	
21 North Ran	ge No. 5	5 East	
SW1/4 of SW1/4 10	40	1952	27.77
SE1/4 of NE1/4 15	40	1952	50.76
N1/2 of NE1/4 of SE1/4			
15	20	1952	21.23
N <sup>1/2</sup> of NE <sup>1/4</sup> of NE <sup>1/4</sup>			
16	20	1952	17.93
NE14 of SW1/4 22	40	1952	13.00
A CARLES A CARLES			

#### THE TAWAS HERALD

		In the second		
Taxes and	Years for Total of Taxes	Years for Total of Taxes Which Interest and	Years for Total of Taxes Which Interest and	Years for Total of Taxes Which Interest and
Years Cents	Description or Parcel U Description D Description D D D D D D D D D D D D D D D D D D	Description or Parcel Description Descript	Description or Parcel	Description or Parcel
	OSCODA TOWNSHIP	OSCODA TOWNSHIP	PLAINFIELD TOWNSHIP	WILBER TOWNSHIP
th S Blk 19	Town No. 24 North Range No. 7 East           N½ of NE¼ 15         1952         20.93           S 80 ft of N 750 ft of E 80 ft of NE¼ of NE¼	Gratwick, Smith & Fryers Addition to the Village of Oscoda Lot 5 25 1952 88.90	Sabin's Little Island Lake SubdivisionLots 4-51952Lot 5319523.99	Town No. 23 North Range No. 8 East           NW¼ of NW¼ 8 40 1952 10.01           W½ of NW¼ 20 80 1952 83.03
oscoda Sable	20 1952 11.22 S 110 ft of N 1040 ft of E 80 ft NE <sup>1</sup> / <sub>4</sub> of NE <sup>1</sup> / <sub>4</sub>	Gratwick, Smith & Fryers Second Addition to the Village of Oscoda	Supervisor's Plat of Timbered Shores Lot 50 1 1952 6.46	In $S\frac{1}{2}$ of NE <sup>1</sup> / <sub>4</sub> a parcel beg at a pt of intersection of the E line of the hwy known as Old US-23
0 th E 16.39	$\begin{array}{cccccccccccccccccccccccccccccccccccc$	Lots 15 to 24 incl. 2 Lot 27 A parent of land is Cost Lot 2 hor of SW 200 of	Lot 34 2 1952 5.25 H. E. Nunn's Plat of the Village of Hale	with the S line of said S½ of NE¼ thence E 8 rds then N 10 rds W 8 rds then S along highway 10 rds to POB 31 .50 1952 2.78
23 81	OSCODA TOWNSHIP Town No. 24 North Range No. 8 East	A parcel of land in Govt Lot 3 beg at SW cor of Lot 25 Blk 2 th W 360 ft to the line between Secs 3-4 th S 3° th S 59° E 294 ft th S 87° E 114 ft th N	Lots 5-6 3 1952 5.25 Part of Out Lot 1 com at a pt 699 ft E and S 1 100000000000000000000000000000000000	SW <sup>1</sup> <sub>4</sub> of SW <sup>1</sup> <sub>4</sub> 32 40 1952 11.63 S <sup>1</sup> <sub>2</sub> of NE <sup>1</sup> <sub>4</sub> 32 80 1952 11.63
20 01	NW ¼ of NE¼ Sec 2 T24N R7E less parcel beg 80 rds W of Sec cor of Secs 35 & 36 T25N R8E 1 & 2	3° E to POB exc a parcel beg at intersection of N'ly line of Adams Ave with N line of Govt Lot	45' W 565 ft from SE corner common to Secs 14- 15-22-23, th S 100 ft, th E 60 ft, th N 100 ft, th W 60 ft to POB 1952 3.99	Big Island Lake Subdivision Blk.
23.81	Secs         T24N         R8E         th         S         20         rds         W         40         rds         N         20         rds         to           POB         2         35         1952         16.09         16.0	3 th N 165 ft th E 145 ft th S parallel with W line of Lot 3 to N'ly line of Adams Ave th W'ly to POB 1952 11.22	RENO TOWNSHIP	Lot 57 1952 3.47 Lots 116 and 117 1952 5.46
13.91	A parcel of land in NW¼ of NW¼ beg at a pt on N ine of Sec 2 36 rds E of NW cor th E 8 rds S 20 rds W 8 rds N 20 rds to POB	Oscoda Boom Co's Division of the Village of Oscoda	Town No. 22 North Range No. 5 East           N½ of NE¼         14         80         1952         40.22	Monument Road Subdivision Lot 22 1952 3.21
6.49	$\begin{array}{c} 2 & 1052 \\ 2 & 1952 \\ \end{array} \begin{array}{c} 6.36 \\ \end{array}$ A parcel of land in NW <sup>1</sup> / <sub>4</sub> of NW <sup>1</sup> / <sub>4</sub> beg at a pt 44 \\ \end{array}	N 45½ ft of Lot 8 19 1952 98.59 Pack, Woods & Co's Addition to the	W <sup>1</sup> / <sub>2</sub> of NW <sup>1</sup> / <sub>4</sub> exc a par 13 <sup>1</sup> / <sub>2</sub> rds N & S & 12 rds           E & W in the SW cor           29         79         1952         46.51	Van Natter's Subdivision Lot 2 1 1952 3.47 W. G. Van Natter's Subdivision
44.04	rds E of NE cor th W 24 rds S 20 rds E 24 rds N 20 rds to POB 2 2 1952 11.22	Village of Oscoda Lots 25 to 37 incl. exc US-23 R-W	S <sup>1</sup> / <sub>2</sub> of SW <sup>1</sup> / <sub>4</sub> of SE <sup>1</sup> / <sub>4</sub> 33 20 1952 4.81	Lot 3 1 1952 3.47
125.58	S½         of         NE¼         19         1952         20.93           NE¼         of         NW¼         of         NE¼         19         1952         45.22	1         1952         8.47           Lots 67 to 69 incl. exc US-23 Hwy R-W         across           Lots 67 to 77 incl.         1         1952         6.35	W <sup>1</sup> / <sub>2</sub> of NE <sup>1</sup> / <sub>4</sub> 34 80 1952 19.19 SHERMAN TOWNSHIP	CITY OF EAST TAWAS Assessor's Plat of Original Plat of Block 5 Lot 7 5 1952 259.22
78.43	19         1952         45.22           NW¼ of NW¼ 19         1952         11.22           NE¼ of SW¼ 19         1952         11.22	Peter C. Dodenhoff's Subdivision No. 1 Lots 5-6 W of Aux. Lot Line	Town No. 21 North Range No. 6 East	Original Plat Lots 8-9-10 12 1952 30.74
21.32 21.32	Town No. 24 North Range No. 9 East Parcel of land in Govt Lot 3 beg at a pt on shore	1952         20.93           Foote         Sight         Subdivision           Lot         18         5         1952         16.09	Beg 408 ft N of SW Sec cor th E 132 ft, S 132 ft E           198 ft N 314 ft, W 330 ft, S 182 ft to POB           4         1952         9.86	Lot 10 and all that part of Hot 11 Block 15 de- scribed as follows: Com at a pt on E side of Lot 11, 9 ft S of NE cor thereof thence N'ly to NE
41.20 31.26	of Van Ettan Lake 10 ft N of SE cor th W 250 ft th N 14° W 150 ft th E 250 ft to shore th S'ly along shore 150 ft more or less to POB	Lot 160 Oscoda Beach Lot 160 1952 6.36	Com 227 ft N of SW Sec cor th N 140 ft E 132 ft, S 140 ft, W 132 ft to POB	cor thence Wly to NW cor thence S'ly on W line of Lot 11, 10 ft thence E'ly to POB
51.13	7 1952 27.67 S 200 ft of N 2120 ft of Govt Lot 1 lying E of line	Lot 205 1952 6.36 Sid Town Subdivision	4 1952 7.79 Beg 674 ft E & 90 ft N of SW Sec cor th N 74 ft, W 66 ft, S 74 ft, E 66 ft to POB	15         1952         27.99           W 35 ft of Lot 3 27         1952         237.82           W½ of Lots 5-6 31         1952         99.08
6.11	200 ft W of & adjacent to US-23 Hwy with excep- tions for easements to US-23 & to Consumers Power Co 11 1952 50.05	Lots 11-12 3 1952 30.65 Lot 5 7 1952 3.96 S 43 ft of N 140 ft of E 100 ft of Out Lot 4	4 1952 9.86 Com 608 ft E of SW Sec cor th E 66 ft, N 90 ft, W	E <sup>1</sup> / <sub>2</sub> of Lots 7-8 33 1952 40.54 Lot 4 35 1952 8.02
W Sec cen of	Parcel of land in Govt Lot 1 beg at a pt on gravel rd 1850 ft N'ly from intersection of E line of said	1952 . 6.36 S 50 ft of N 340 ft of E 100 ft of Out Lot 4 & 5	66 ft, S 90 ft to POB 4 1952 9.86	Lot 12         38         1952         52.66           Lot 9         40         1952         99.08           Lot 10         40         1952         99.08
1 or L 12.22	Lot & E & W $\frac{1}{4}$ line of Sec 16 th N'ly along rd 75 ft E'ly at rt angles 250 ft SE'ly at rt angles 75 ft W'ly 250 ft to POB	1952         6.36           Supervisor's Plat No. 1         1           Lots 15-16         1952         18.55	S 525 ft of E 50 ft of W 724 ft 4 1952 5.70 Beg 740 ft E of SW Sec cor th N 210 ft, W 16 ft, S	E <sup>1</sup> / <sub>2</sub> of Lots 1-2 and W <sup>1</sup> / <sub>4</sub> of Lots 11-12 40 1952 53.56
W by of NW	A parcel of land in the NE fr'l <sup>1</sup> / <sub>4</sub> beg at a pt S	Lot 95 Tate's Pinecrest 1952 6.36	210 ft, E 16 ft to POB 4 1952 18.26	Lot 5 41 1952 160.34 E <sup>1</sup> / <sub>2</sub> of Lots 11 & 12 41 1952 47.05
th N N line	401 ft W 312 ft & S 48° E 50 ft from NE cor of said <sup>1</sup> / <sub>4</sub> th S 40° W 250 ft S 48° E 50 ft N 40° E 250 ft N 48° W 50 ft to POB	Van Ettan Lake East ShoresLot 28 exc the S 56 ft19524.16	N 66 ft of S 276 ft of E 352 ft of W 1302 ft 4 1952 5.70	Lot 7 43 1952 229.19 T22N - R8E
16.79	A parcel of land in the NE fr'1 ¼ beg at a pt S	Wakefield Park           Lot 17         1952         6.36           Lot 18         1952         18.45	S 60 ft of N 922 <sup>1</sup> / <sub>2</sub> ft of W 120 ft of E 153 ft of SE <sup>1</sup> / <sub>4</sub> of SE <sup>1</sup> / <sub>4</sub> 5 1952 5.70	Sec. NW¼ of SW¼ of NE¼ Sec. 20 exc S 338 ft there- of and reserving 2 rds which grantor combines
at its Shore	401 ft W 312 ft & S 48° E 100 ft from NE cor of said <sup>1</sup> / <sub>4</sub> th S 40° W 250 ft S 48° E 50 ft N 40° E 250 ft N 48° W 50 ft to POB	Lot 18 1952 18.45 Lots 20-21 1952 6.36 Lot 40 1952 6.36	$NW'_{4}$ of SE'_{4} exc N'_{2} of N'_{2} of NW'_{4} of SE'_{4} 7 30 1952 9.86	with 2 rds W of NE <sup>1</sup> / <sub>4</sub> of SW <sup>1</sup> / <sub>4</sub> 20 1952 34.03
S 53° th N	NE <sup>1</sup> / <sub>4</sub> of NW <sup>1</sup> / <sub>4</sub> 22 1952 11.22 NE <sup>1</sup> / <sub>4</sub> of NW <sup>1</sup> / <sub>4</sub> 22	PLAINFIELD TOWNSHIP Town No. 23 North Range No. 5 East	NE <sup>1</sup> / <sub>4</sub> of NE <sup>1</sup> / <sub>4</sub> exc D & M R-W 10 36 1952 22.45 Com 150 ft N of SW cor of NW <sup>1</sup> / <sub>4</sub> of NW <sup>1</sup> / <sub>4</sub> th N	E <sup>1</sup> / <sub>2</sub> of W <sup>1</sup> / <sub>2</sub> of SE <sup>1</sup> / <sub>4</sub> of NE <sup>1</sup> / <sub>4</sub> 20 1952 34.03 E <sup>1</sup> / <sub>2</sub> of SE <sup>1</sup> / <sub>4</sub> of NE <sup>1</sup> / <sub>4</sub>
4.91 ft 10.70	A parcel of land in Govt Lot 4 beg at a pt 50 ft S'ly of SW intersection of losco Co Rd & Wood- land Dr th S 53° W to shore th SE on shore 50 ft	Part of Fr'l NE¼ of NE¼ beg at a pt 60 rds N of the SE corner thereof, th N 4 rds, th W 20 rds, th S 4 rds, th E 20 rds to POB	200 ft E 230 ft, S 200 ft, W 230 ft to POB 16 1.05 1952 5.70	20 1952 21.03 W <sup>1</sup> / <sub>2</sub> of NW <sup>1</sup> / <sub>4</sub> of NW <sup>1</sup> / <sub>4</sub>
	th N 53° E to Iosco Co Hwy th NW 50 ft to beg 22 1952 27.67	Part of SW <sup>1</sup> / <sub>4</sub> of SW <sup>1</sup> / <sub>4</sub> and part of Govt . Lot 6	NE <sup>1</sup> / <sub>4</sub> of NW <sup>1</sup> / <sub>4</sub> exc 1 A in NE cor & S 17 <sup>1</sup> / <sub>2</sub> rds exc hwy & Cons Power easements 22 30 1952 16.15	Alice C. Dimmick's Addition blk
22.93 22.93 on	Parcel of land in Govt Lot 4 beg at a pt 153.6 ft S'ly of SW intersection of Iosco Co Rd and Wood- land Dr th S 53° W to shore th SE along shore 50	(desc) all the part of the SW ¼, Sec 4 lying S & W of the N'ly & E'ly line of the former D & M	Com at SE cor of NE¼ of NW¼ th N 17½ rds, W 80 rds, S 17½ rds, E 80 rds to POB	W <sup>1</sup> / <sub>2</sub> of Block 6 Joseph Dimmick's Addition
4.58	ft th N 53° E to Iosco Co Hwy th NW to ft to beg 22 1952 32.88 N <sup>1</sup> / <sub>2</sub> of the NW <sup>1</sup> / <sub>4</sub> Sec 22 less & exc roads & R-W	RR R-W 4 1952 26.24 Fr'l N $\frac{1}{2}$ of SW $\frac{1}{4}$ and part of NW $\frac{1}{4}$ of SE $\frac{1}{4}$ (desc) beg at the W $\frac{1}{4}$ post of Sec 7, th E 160 rds,	$\begin{array}{cccccccccccccccccccccccccccccccccccc$	Lots         8-9         1         1952         59.95           Lot         11         2         1952         8.81           Lot         7         3         1952         53.56
62.71	of D & M $22$ 1952 16.09 A parcel of land in Govt Lot 4 desc as follows:	tn S 80 ras, th W 160 ras, th N 80 rds to POB 7 1952 21.30	N <sup>1/2</sup> of N <sup>1/2</sup> of SW <sup>1/4</sup> 23 40 1952 26.62	Emery Bros. Addition           Lot 3         78         1952         21.03           Lot 7         79         1959         97.59
4.58	from W ½ post common to Sec 22 & 27 T24N R9E as located by John Applin Iosco Co Surveyor running N 823 ft th E 177 ft to a concrete monu-	Fr'l SW ¼ of SW ¼ 7 1952 11.40 Part of S½ of SW ¼ beg at a pt 480 ft E of the	W 10 rds of E <sup>4</sup> / <sub>2</sub> of W <sup>4</sup> / <sub>2</sub> of NE <sup>4</sup> / <sub>4</sub> of NE <sup>4</sup> / <sub>4</sub> 29 5 1952 7.79 E 6 rds of the W 16 rds of E <sup>4</sup> / <sub>2</sub> of W <sup>4</sup> / <sub>2</sub> of NE <sup>4</sup> / <sub>4</sub> of	Lot 7 78 1952 27.52 Newman's Addition E 54 ft of Lot 3 entire Lot 4 & E 120 ft of Lot
4.58 4.58	ment set on W line of R-W of Co Rd formerly M-72 th N'ly along said W line of said Rd 237.5	SE corner of Sec 14, th N 429 ft, th E 88 ft, th S 429 ft, th W 88 ft to POB (exc) the N 181 ft of said	NE <sup>1</sup> / <sub>4</sub> 29 3 1952 5.70 S <sup>1</sup> / <sub>2</sub> of SE <sup>1</sup> / <sub>4</sub> 30 80 1952 17.31	5 & 6 19 1952 60.06 E 122 ft of Lots 5-6
62.71 25.98 <b>4.58</b>	ft to stake which is POB th W 177.5 ft th N'ly 75 ft parallel to said Co Rd th E 177.5 ft to a stake set on W line of R-W of said Co Rd to POB	desc 14 1952 18.84 Part of the W½ of SE¼ com at the SE corner thereoi, th N 40 rds, th W 32 rds, th S 40 rds, th	N <sup>1</sup> / <sub>2</sub> of         NE <sup>1</sup> / <sub>4</sub> 31         80         1952         65.48           S <sup>1</sup> / <sub>2</sub> of         NE <sup>1</sup> / <sub>4</sub> 31         80         1952         170.34           NW <sup>1</sup> / <sub>4</sub> of         SW <sup>1</sup> / <sub>4</sub> 34         40         1952         11.97	20         1952         34.03           F. Scheffler & Co's Addition         2         1         1952         79.58
	Parcel of land in Govt Lot 3 beg at a meander	E 32 ras to POB 14 1952 28.73	TAWAS TOWNSHIP Town No. 21 North hange No. 7 East	Fr'l Lots 4 & 5 12 Trustee's Addition 1952 14.50
29.04	stake on shore of Van Ettan Lake on line between Secs 27 & 28 th E'ly along shore 340.5 ft to POB th S 24° 21' W 115.6 ft S 19° 16' W 65 ft to S line	Part of Fr'l W <sup>1</sup> / <sub>2</sub> of NW <sup>1</sup> / <sub>4</sub> com at a pt 25 rds 5 ft 5 m S of the NW corner of Sec 19, th S 20 rds, th	Com at int of the E'ly line of US hwy 23 & the E	Lot 5 & N <sup>1</sup> / <sub>2</sub> of Lots 3-4 56 1952 34.03
27.77 50.76	of former Van Ettan Dam Rd th N'ly along Rd to Van Ettan Creek to shore of Van Ettan Lake th	E s ras, th N 20 ras, th W s ras to POB 19 1952 16.34 That part of S <sup>1</sup> / <sub>2</sub> of SW <sup>1</sup> / <sub>4</sub> lying E of the former	sec line, th S 400 ft, th W to E line of hwy, th E'ly along hwy to POB 2 1.70 1952 64.25	Fr'l Blocks 58 & 59         1952         34.03           Lots         1-2-15         64         1952         79.58           Lots         5-6         64         1952         79.58
21.23	W'ly along shore to POB except Nicholas Delzingro 27 1952 40.75	D & M RR R-W (exc) com at the int of N line of said 80 acres with the E line of said D & M RR	Com at NW cor of E½ of NE¼, th E 10 rds, S 16 rds, W 10 rds, th N 16 rds to POB	Lots 5-6 64 1952 34.03 Lot 5 & W 8 rds of Lot 6 69 1952 47.05
17.93 13.00	A parcel of land in Govt Lot 3 beg on N meander line of Lot 3 21.5 ft E'ly from NW cor of Lot 3 & 355 ft S'ly on said line of S'ly boundary of Twp	R-W, th E 363 ft, th S 300 ft, th W to said R-W, th N'ly to POB with easement over 50 ft with strip E of and adjacent to former D & M RR R-W	2 1 1952 13.30 W <sup>1</sup> / <sub>2</sub> of NE <sup>1</sup> / <sub>4</sub> 2 80 1952 243.77 E <sup>1</sup> / <sub>2</sub> of E <sup>1</sup> / <sub>2</sub> of NW <sup>1</sup> / <sub>4</sub> exc 2.52 A D & M & Con-	Lot 1 70 1952 99.08 CITY OF TAWAS CITY
30.62	Rd th S'ly on meander line 250 ft to N'ly shore of Van Ettan Creek NE'ly along said Creek 49 ft N	(also exc) com at the SW corner of Sec 23, th N 238 ft, th E 1830 ft, th S 238 ft, th W 1830 ft to	sumers 2 37 1952 210.52 W <sup>1</sup> / <sub>2</sub> of E <sup>1</sup> / <sub>2</sub> of NW <sup>1</sup> / <sub>4</sub> of exc 2.53 A D & M & Con-	Original Plat The E 35 ft of Lot 5 and the W 22 ft of Lots 6
56.72 38.95 29.12	to S'ly boundary of Twp Rd 27 1952 17.20 Lot 4 exc E'ly 400 & exc the S 520 ft & exc the	POB 23 1952 50.95 PLAINFIELD TOWNSHIP Town No. 23 Norin Range No. 6 East	sumers & exc one half acre in NE cor of W <sup>1</sup> / <sub>2</sub> of E <sup>1</sup> / <sub>2</sub> of NW <sup>1</sup> / <sub>4</sub> 2 1952 197.48 SW <sup>1</sup> / <sub>4</sub> of NW <sup>1</sup> / <sub>4</sub> exc D & M & Consumers	and 7 14 1952 83.00 Lot 18 27 1952 3.79
50.76 32.70	following: a parcel of land beg at a pt N 8° 15' E 1620 ft from meander post on Sec line between	Part of E <sup>1</sup> / <sub>2</sub> of Govt Lot 1 com at a pt 2432 ft N of the <sup>1</sup> / <sub>4</sub> post common to Secs 18 and 19, th W 210 ft,	2 1952 198.72 NE <sup>1</sup> / <sub>4</sub> of SW <sup>1</sup> / <sub>4</sub> exc com 19 rds 10 ft S of cen Sec	Lot 9 32 1952 44.99 Lot 4 36 1952 22.07
45.85 46.86 41.93	Secs 27 & 34 th N 6° 51' E 100 ft N 87° 30' W to US-23 Hwy S 6° 51' W 100 ft S 87° 30' E to POB also exc a parcel of land beg approx marked by	th N 208 ft, th E 210 ft, th S 208 ft to POB 18 1952 6.46 Fr'1 SW 1/4 30 150.56 1952 125.07	post th S 200 ft, th W 200 ft, th N 200 ft, th E to           POB         2         39         1952         198.72	Lots 12 & 13 37 1952 6.78 Lot 1 45 1952 34.12
, th S	gas pipe N 8° 15' E 1820 ft from meander post on shore of Lake Huron th S 8° 15' W along meander	W 1/2 OF SE 1/4 30 80 1952 26.24 NW 1/4 OF NE 1/4 31 40 1952 13.90	NW <sup>1</sup> / <sub>4</sub> of SW <sup>1</sup> / <sub>4</sub> 2 40 1952 199.37 E <sup>1</sup> / <sub>2</sub> of NW <sup>1</sup> / <sub>4</sub> exc com 33 ft S and 33 ft W of the NE cor, th W 10 rds, th S 16 rds, th E 10 rds, th N	<b>T22N - R7E</b> A parcel in Govt Lot 4 Sec 36 T22N-R7E com at a pt which is 801.9 ft E of NW cor of sd lot 4 th S
4.79	line 100 ft to POB including all land lying E of parcel to shore line & exc a parcel comm at the meander post on the N line of Lot 4 on the shore	Fr'l N <sup>1</sup> / <sub>2</sub> of NW <sup>1</sup> / <sub>4</sub> 31 1952 26.24 Island in Little Island Lake	16 rds to POB & exc com 33 ft S and 12 rds W of the NE cor, th W 16 rds, th S 10 rds, th E 16 rds, th N 10 rds to POB & exc com 33 ft S and 28 rds	47° 45′ E 682 ft to US-23 Hwy th SW'ly along Hwy 140 ft th N 64° 35′ W 604 ft to beg 36 1952 55.43
10.93 20.33	of Lake Huron th S along meander line to a pt N 8° 15' E 2620 ft from meander post on shore of	35 1952 8.96 PLAINFIELD TOWNSHIP	W of the NE cor, th W 10 rds, th S 16 rds, th E 10 rds, th N 16 rds to POB & exc com 33 ft S and 48	A parcel in Govt Lot 4 Sec 36 T22N-R7E com at a pt 801.9 ft E and S 64° 35' E 604 ft to US-23
10.93 Sub & f Sub	Lake Huron between Secs 27 & 34 th N 87° 30 ft W to the E'ly line of US-23 th N'ly along Hwy line to N line of lot 4 th E along N line to POB	Town No. 24 North Range No. 5 East NE¼ of SW¼ 3 40 1952 26.24 Part of Govt Lot 5 and part of Lot 15 Block C	rds W of the NE cor, th W along the road 10 rds, th S 16 rds, th E 10 rds, th N 16 rds to POB & exc com 33 ft S and 58 rds W of the NE cor, th W	Hwy and 300 ft SW'ly along Hwy from the NW cor of Govt Lot 4 th NW to a pt 801.9 ft E and 159 ft S of NW cor of sd lot th S 50 ft th SE'ly to
6.21	Parcel of land in Govt Lot 4 beg at a pt N 8° 15'	Jose Lake Resort as Recorded com on E'ly line of Lot 15 Block C 50 ft NE'ly from the S'ly corner	along the road 10 rds, th S 16 rds, th E 10 rds, th N 16 rds to POB 3 1952 18.05	US-23 Hwy to a pt 75 ft SW from beg th NE'ly to beg 36 1952 60.80
or, th 3.88	E 920 ft from meander post on Sec line of Secs 27 & 34 th N 8° 15' E 200 ft th N 87° 30' W 400 ft th S 6° 51' W 200 ft th S 87° 30' E to POB	thereof, th NE'ly 50 ft, th NW'ly parallel with S'ly line of Lot 15 to shore of Jose Lake, th S'ly along shore a sufficient distance to make a 50 ft	NE <sup>1</sup> / <sub>4</sub> of SW <sup>1</sup> / <sub>4</sub> exc D & M & Consumers 3 35.18 1952 10.93 S <sup>1</sup> / <sub>2</sub> of NW <sup>1</sup> / <sub>4</sub> of SE <sup>1</sup> / <sub>4</sub>	<b>T22N - R8E</b> Com at the NW cor of Sec 30 T22N-R8E th S 412.5 ft E 264 ft N 412.5 ft W 264 ft to POB except M-55
W 80	A parcel of land in Govt Lot 2 beg on the shore	lot, in SE'ly to POB 9 1952 6.46	3         20         1952         8.57           SE¼ of NE¼         4         40         1952         12.11	R-W 30 1952 31.21 Brown's Addition
) ft, S	of Van Ettan Lake 250 ft S'ly from SE cor of Govt Lot 5 Sec 21 th W'ly 250 ft S'ly 50 ft S'ly 250 ft N'ly 50 ft to POB	Part of Fr'l SW <sup>4</sup> of SW <sup>4</sup> com at a pt 332 ft E and 290 ft N of the SW corner thereof, th S 40 ft, th N 10 ft, th E 45 ft, th N 228 ft, th W 85 ft, th S	NE¼ of SE¼ 4 40 1952 10.93 TAWAS TOWNSHIP	Lots 1-2 Lot 3 Lot 4 1952 17.31 1952 17.31
15.61 <sup>1</sup> ⁄ <sub>4</sub> , th	$\begin{array}{cccccccccccccccccccccccccccccccccccc$	238 ft to POB 18 1952 3.99 Part of N <sup>1</sup> / <sub>2</sub> of Fr'l SW <sup>1</sup> / <sub>4</sub> of NW <sup>1</sup> / <sub>4</sub> com at the NW	Town No. 22 North Hange No. 7 East W <sup>1</sup> / <sub>2</sub> of W <sup>1</sup> / <sub>2</sub> of E <sup>1</sup> / <sub>2</sub> of SW <sup>1</sup> / <sub>4</sub>	Lot 9 1952 17.32 First Addition to the Elms
6.17 20 rds,	M-171 S'ly along Hwy 7 rds W 30 rds N 21 rds 12 ft E 16 rds to POB	corner thereof, th E 200 ft th S 100 ft, th W 200 ft, th N 100 ft to POB 19 1952 16.34	W <sup>1</sup> / <sub>2</sub> of NE <sup>1</sup> / <sub>4</sub> 22 80 1952 24.95 W <sup>1</sup> / <sub>2</sub> of NE <sup>1</sup> / <sub>4</sub> 22 80 1952 107.10	Lot 20         1952         44.49           Lot 36         1952         55.36           Lot 37         1952         44.67
9.73 10.91	28 1952 18.55 Parcel of land in NW¼ of SE¼ beg 7 rds 6 ft S of NE cor of said ¼ W 22 rds N 7 rds 6 ft W 11	Part of Govt Lot 2 com on the S line 21 rds W of its intersection with the W'ly bank of the S	S <sup>1</sup> / <sub>2</sub> of NW <sup>1</sup> / <sub>4</sub> 22         20         1952         9.19           S <sup>1</sup> / <sub>2</sub> of NW <sup>1</sup> / <sub>4</sub> 22         80         1952         43.93	Lot 41 1952 55.36 Ferguson's Addition
n S 10	rds S 14 rds 12 ft E 33 rds N 7 rds 6 ft to POB exc Hwy easement 28 1952 20.93	Branch River, th N'ly to a pt on the S'ly shore of River 125 ft W'ly along said shore from a pt due N of beg, th SE'ly along shore to thread of S	Com at cen post of Sec, th NW to N 8th post, th 80 rds, W to Sec cor, th SE to POB 40 A M or L	Lots 4-5-6 & E 34 ft of Lot 7 3 1952 6.74
3.88 W 100	Parcel of land in NW¼ of SE¼ beg at a pt 17 rds & 12.5 ft S of NE cor of said ¼ th W 17 rds 13 ft to E side of M-171 th S'ly on E side of said hwy	Branch River, th along River to S line of Sec 19, th W 21 rds to POB less & exc that part lying N of Wickert Road 19 1952 0.46	exc com at Sec cen, th NW 20 ft to POB, th along Plank Road NW 495 ft, NE at rt ang 215 ft, SE 522 ft to POB 23 38.78 1952 57.05	City of Tawas City P. Hazen's Addition Lots 5-6 8, 1952 4.50
13.26 183.8	$\frac{1}{4}$ to POB 28 1952 11 22	The NW 1/4 OF NE 1/4 OF SE 1/4 OF NE 1/4 23 1952 18.84	NW <sup>1</sup> / <sub>4</sub> of NE <sup>1</sup> / <sub>4</sub> 24 40 1952 56.16 Beg S 0° 45' E 20 ft from NE cor of SE <sup>1</sup> / <sub>4</sub> of NW <sup>1</sup> / <sub>4</sub> , th N 89° 15' W 1196.7 ft to NE'ly line of hwy, S	John W. King's First Addition The W 47 ft of Lot 3 and the E 8 ft of Lot 4 and a
5.02 S 13	Parcel of land in NW¼ of SE¼ beg at a pt on W line of said ¼ 399 ft N of SW cor th N 80 ft E 300 ft S 80 ft th W 300 ft to POB	The SW <sup>1</sup> / <sub>4</sub> of NE <sup>1</sup> / <sub>4</sub> of SE <sup>1</sup> / <sub>4</sub> of NE <sup>1</sup> / <sub>4</sub> 23 1952 6.46 The W <sup>1</sup> / <sub>2</sub> of NE <sup>1</sup> / <sub>4</sub> of NW <sup>1</sup> / <sub>4</sub> of SE <sup>1</sup> / <sub>4</sub> of NE <sup>1</sup> / <sub>4</sub>	44° E 106.4 ft to POB, S 44° E 66 ft of sd 40 A N on sd E line to pt N 54° 30′ E of POB, S 54° 30′ W	parcel in Lot 5 desc as com 13 ft W of the SE cor of Lot 3 th S 8 ft th W 55 ft th N 8 ft th E 55 ft to beg 1 1952 $66.75$
8.57 39.12	28 Village of Oscoda Blk	23 1952 3.99 NW¼ of NE¼ of SW¼ of NE¼	to POB 25 1952 6.22 Part of NE¼ of NE¼ com at the SE cor, th W 16 rds, th N 20 rds, th E 16 rds, th S 20 rds to POB	A parcel in Lot 5 desc as com 8 ft S of the SW cor of Lot 4 th E 133 ft th S 65 ft th W 133 ft th N 65
29.71 ft W	Lot 3 2 1952 16.06 A parcel of land beg at NE cor of Lot 4 Blk 2 th	NE <sup>1</sup> / <sub>4</sub> of NW <sup>1</sup> / <sub>4</sub> of SW <sup>1</sup> / <sub>4</sub> of NE <sup>1</sup> / <sub>4</sub> 23 1952 6.46 1952 6.46	30 1952 10.93 W <sup>1</sup> / <sub>2</sub> of W <sup>1</sup> / <sub>2</sub> of SE <sup>1</sup> / <sub>4</sub>	ft to beg 1 1952 61.30 John W. King's Third Addition Lot 29 and part of Lot 28 desc as com at a pt on
river, 13.26	E to shore of Lake Huron S'ly along said shore to intersection of shore of Lake Huron and S line of Blk 2 extended to intersection shore th W to SE	Part of W <sup>1</sup> / <sub>2</sub> of SE <sup>1</sup> / <sub>4</sub> com at a pt on S line of Hwy M-65 877 ft W of its inter with the E line of said	31 40 1952 25.08 W <sup>1</sup> / <sub>2</sub> of E <sup>1</sup> / <sub>2</sub> of SE <sup>1</sup> / <sub>4</sub> exc 1 72-100 A deeded to D & M RR Co & Eastern Power Co	W side of Hwy US-23 18 ft SW from NE cor of Lot 28 th W'ly to Tawas River th S'ly along river
22.68	cor of Lot 3 Blk 2 th N along E line of Lots 3 and 4 Blk 2 to POB 2 1952 79.20	80 acres, th W 120 ft, th S 300 ft, th E 120 ft, th N 300 ft to POB 23 1952 26.24 Part of NE <sup>1</sup> / <sub>4</sub> of NW <sup>1</sup> / <sub>4</sub> com at a pt 120 ft E and	35 38.28 1952 62.25 Tawas Heights Subdivision	35 ft to S'ly line of Lot 28 th E'ly along said line to Hwy US-23 th NE'ly along W side of Hwy 44 ft to beg 1952 39.55
3.88 3.88 3.88	Lots 2-3 4 1952 74.35 Lot 3 6 1952 54.92 N <sup>1</sup> / <sub>2</sub> of N <sup>1</sup> / <sub>2</sub> of Lot 1	233 ft S of the NW corner thereof, th S 200 ft, th E 120 ft, th N 200 ft, th W 120 ft to POB	Blk 1952 195.99	Lot 13 2 1952 54.06
3.88	N 1-3 of Lot 2 7 1952 45.22 1952 6.36	26 1952 6.46 PLAINFIELD TOWNSHIP Town No. 24 North Range No. 5 East	Lot 20 and E½ of Lot 21 1952 44.49	Lots 76-77-78 10 1952 38.29 F. Sheffler & Co's Addition
3.88 5.02	N 40 ft of E½ of Lot 3         1052         16.09           Lot 9         10         1952         45.22	Part of NE <sup>1</sup> / <sub>4</sub> of NW <sup>1</sup> / <sub>4</sub> com at a pt 240 ft E of the NW corner thereof, th S 433 ft, th E 240 ft, th N	WILBER TOWNSHIP Town No. 23 North Range No. 7 East	Lot 3 1 1952 4.17 Lots 2-3 6 1952 6.78 NE'ly ½ of Lot 7 & Entire Lot 6
6.21	OSCODA TOWNSHIP Village of Oscoda	433 ft, th W 240 ft to POB 26 Chain Lakes Health Resort 21.30	Beg at NW cor of SW¼ of SW¼, Sec 5 T23N R7E, running thence E'ly parallel to the S line of said Sec 5 528 ft, thence S'ly parallel to the W Sec	Lots 3 and portion of Lot 7 Block 12 Wheelers
3.88 3.88 3.88	Lot 7 Blk 12 except a parcel of land in Lot 7 beg at a pt 37 ft S of NW cor of said Lot th E'ly 102 ft S 23.75 ft th W 102 ft th N 23.75 ft to POB and	Lot 1         2         1952         21.30           Lot 5         7         1952         6.46	said Sec line 528 ft to the W line of said Sec 5, th	Second Addition to square out said lot 3 to full lot front 60 ft on Lake St and ext 120 ft deep NW'ly
3.88 3.88	the E 30 ft of said Lot 7 together with any other title or interest in said Blk 12 in addition thereto	Lot 7 7 1952 6.46 First Addition to Flint Police Club Subdivision	N'ly 165 ft to the POB 5 2 1952 52.47	Lot 3 16 1952 43.54 Lot 6 23 1952 54.06 Lot 6 23 1952 4.17
3.88 3.88	A parcel of land in Blk 16 beg at a pt on W line of State St- US Hwy 23 347 ft N from SF acr of	Lot 21 1952 11.40 Iosco Heights Subdivision	S <sup>1</sup> / <sub>2</sub> of NW <sup>1</sup> / <sub>4</sub> less a strip of land 66 ft in width extending 33 ft in width of a center as staked on the ground. Beg on N boundary of SE <sup>1</sup> / <sub>4</sub> of NW <sup>1</sup> / <sub>4</sub>	Wheeler's Second Addition           Lot 6         9         1952         12.93           E½ Lot 7 & 8         12
13.26	W line of Pearl St if extended N 255 ft th E'ly and	Lots         6-7-8         1         1952         11.40           Lots         1-2         4         1952         6.46           Lot         5         11         1952         3.99	Sec 13 T23N R7E, at a pt 66 ft W of NE cor of S <sup>4</sup> / <sub>2</sub> of NW <sup>4</sup> / <sub>4</sub> of Sec 13 T23N R7E 16 ft W of center of	E 12 Lot 7 & 8 12 Fr Lot 4 in Sheffler's Add 14 1952 75.08
3.88 3.88	N'ly along the old channel of AuSable River now called the Bayou to a pt due W of a pt on W line of State St 85 ft N th S to D	Kokosing Subdivision Lot 432 1952 3.99	Sec 13 13 78.30 1952 28.68 NE <sup>1</sup> / <sub>4</sub> of NW <sup>1</sup> / <sub>4</sub> less N <sup>1</sup> / <sub>2</sub> of SW <sup>1</sup> / <sub>4</sub> of NE <sup>1</sup> / <sub>4</sub> of NW <sup>1</sup> / <sub>4</sub> except the W 20 ft thereof and the S 10 ft thereof	CITY OF WHITTEMORE Town No. 21 North Range No. 5 Fast
13.26 3.88	Lot 1 16 1952 224.82 1952 122.90	Supervisor's Plat of Long Lake Village Lot 2 1 1952 26.24 Lot 3 (exc) SW 40 ft	to be used in common with adjoining land owners	com at SE cor of NE¼ of SE¼ of Sec 3, th W 16 rds, th N 30 rds, th E 16 rds, th S 30 rds to POB
3.88 3.88	Lot 2 23 1952 16.09 S 45 ft of Lot 12 23 1952 11.22 Daley's Addition	Lot 6 1 1952 50.95 2 1952 60.82	NW <sup>1</sup> / <sub>4</sub> Sec 32 T23N R7E except the N 10 ft thereof also except NE <sup>1</sup> / <sub>4</sub> of S <sup>1</sup> / <sub>2</sub> of NE <sup>1</sup> / <sub>4</sub> of NW <sup>1</sup> / <sub>4</sub> also except SE <sup>1</sup> / <sub>4</sub> of S <sup>1</sup> / <sub>2</sub> of NE <sup>1</sup> / <sub>4</sub> of NW <sup>1</sup> / <sub>4</sub>	3 3 1952 44.16 Blk Bullock & Horr's Plat of Original Plat
t, S 50	Lots 2-3 Lot 13 Lot 22	Part of Out Lot E beg at the NE'ly corner of Out Lot E, th S 60 ft, th W 60 ft, th N 120 ft, to S line of Main St, th SE to POB	NE44 of SW44 36 40 1952 14.15	Lots 2 & 3 10 1952 38.05 Robert G. Allen's Addition
3.88		1958 16.34	W1/2 of SW1/4 39 90 1952 11.68	Lots 1-2-10 I 1952 13.69

 NE44 of SW44 22
 40
 1952
 13

 N½ of N½ of SE44
 26
 40
 1952
 33

 S½ of NW4 27
 80
 1952
 36

 SW4 of SW44 27
 40
 1952
 36

 SE4 of SW44 27
 40
 1952
 36

 SE4 of SW44 27
 40
 1952
 36

 SE4 of SW44 27
 40
 1952
 36

 N½ of SW44 27
 40
 1952
 36

 N½ of SW44 33
 40
 1952
 32

 N½ of SW44
 33
 80
 1952
 32

 N½ of SW44
 34
 80
 1952
 41

 Com 2 rds E of the NW cor post, th E 12 rds, th
 24 rds, th
 35
 2
 1952
 4

 GRANT TOWNSHIP
 35
 2
 1952
 4

 GRANT TOWNSHIP
 100
 1952
 10

 The W 300 ft of Gov't Lot 6 A F Cawin's Sub
 A F Cawins No. 1 & A F Cawins Replat of S
 No 1

 2
 1952
 6
 1952
 6

 Part of SW14 of SW14
 2
 1952
 6

 No 1
 2

 A F Cawins No. 1 & A F Cawins Replat of S.

 No 1
 2
 1952
 6.

 Part of SW¼ of NW¼ com 21 rds W of SE cor,
 9
 9
 1952
 6.

 Part of SW¼ of NW¼ com 21 rds W of SE cor,
 9
 9
 1952
 3.

 Com 500 ft S of NE cor of SE¼, th S 200 ft, W
 9
 .9
 1952
 3.

 Com 500 ft S of NE cor of SE¼, th S 200 ft, W
 rds, N 200 ft, E 80 rds to POB
 10
 1952
 10.

 Com 1200 ft W of NE cor of SE¼, th W 120 ft, 300 ft, E 120 ft, N 300 ft to POB
 10
 1952
 15.

 Com 400 ft S & 1160 ft W of NE cor of SE¼, N 75 ft, W 140 ft, S 75 ft, E 140 ft to POB
 10
 1952
 6.

 Com 24 rds S of NW Sec cor, th S 8 rds, E 20 rd
 N 8 rds, W 20 rds to POB
 15
 1952
 9.

 SE¼ of NW¼
 15
 40
 1952
 10.

 Com 23 rds S of NE cor of SE¼ of SE¼, th S
 10
 1952
 10.

N 8 rds, W 20 rds to POB 15 1952 ( SE¼ of NW¼ 15 40 1952 10 Com 23 rds S of NE cor of SE¼ of SE¼, th S rds, W 25 rds, N 10 rds, E 25 rds to POB 15 1 1952 3 Com 260 ft N & 33 ft W of SE Sec cor, th W ft, N 50 ft, E 100 ft, S 50 ft to POB 19 1952 13 Com 16 rds N & 919 ft W of E ¼ post, th W 18 ft, N 14 rds, E 183.8 ft, S 14 rds to POB 20 1952 5. Com at cen of SE¼, th N 13 rds, E 13 rds, S rds, W 13 rds to POB 20 1952 8.

1952

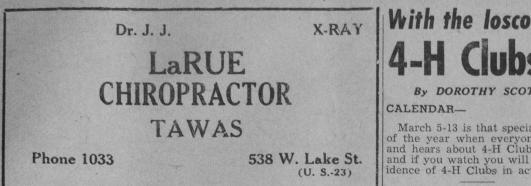
Inter Lakes Resort Subdivision Lot 1 
 2
 1000

 Palm Beach Subdivision
 1952

 3
 1952

 3
 1952
 2 Lot 6 Lot 14 Sand Lake Heights Pl

Sand La of Out Lot 2 cc. 100 M, N 50 ft



COLE'S

FULL SUSPENSION

By DOROTHY SCOTT March 5-13 is that special week

for the "4-H Club Girl" project. It is an inexpensive activity be-cause most of the grooming materials which girls learn about are those in everyday use. In addition to finding out about personal grooming, the 4-H girl develops her personality and sense of etiquette through answering questions in a 4-H bulletin and referring to books on manners.

THE TAWAS HERALD

n manners. of the year when everyone talks and hears about 4-H Clubs. Yes, and if you watch you will see ev-idence of 4-H Clubs in action.

idence of 4-H Clubs in action. Be sure to see Laidlawville 4-H Club's exhibit in the window at the Tawas Flower Shop. Professional looking argyle socks, sweaters in pattern stitch or with knit-in designs are a goal for every 4-H Club girl working on a knitting project. "We had our weekly project "We had our weekly project Wednesday, February 23. There were eight girls present. Judy Bowlsby gave a demonstation on manicuring fingernails. We also discussed bathing and care of the teeth. Next week we are to have our fingernails manicured when we meet for our lesson." Judy

for every 4-H Club ght working on a knitting project. Before argyles comes a year of learning fundamental stitches. In between, 4-H'ers knit cardi-gan and slip-over sweaters, baby jackets and booties. Girls in Burleigh Wizards, gan and slip-over sweaters, baby jackets and booties. Girls in Burleigh Wizards, Reno Topnotchers, Hale Happy Hustlers, Laidlawville and Ala-baster-Whitney 4-H Clubs are doing knitting projects this year. Judy Bowlsby has the dis-tinction of being knitting teacher for her mother. Kathleen Nelkie, 10-years-old, is finishing two

10-years-old, is finishing two knitting projects. Sandra Ulman has knit seven pairs of mittens for members of her family. Determine the seven the


Seventy-seven counties in the state gave camping experience to 7,980 boys and girls in 1954. Good grooming goes right along with good-looking clothes. Laidlawville and Burleigh Wiz-





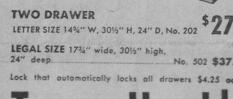
### Hemlock News







FILE

BRAND NEW







### Cardinals

Dunham, f Pavlik, f	3
Pavlik, f	4
Pagel, c	9
Hall, g	9
Fuerst, g	0
Redmond, S. Redmond, E. Provoast	0
Redmond, S	1
Redmond, E	0
Provoast	0
HALE I Baker, f Gertz, f Shellenbarger, c	1
HALE	FG
Baker, f	4
Gertz, f	1
Shellenbarger, c	8
Blood of	
Allen	1
McKenzie	0
WHITTEMORE	0 FG
Allen McKenzie WHITTEMORE Dunham, f	0 FG 2
McKenzie WHITTEMORE Dunham, f Pavlik, f	0 FG 2 11
Pavlik, f Pagel, c	11
Pavlik, f Pagel, c Hall, g Fuerst, g Freel HARRISVILLE Gozdor, S. f Gozdor, J. f Coseo, c	11 4 6 3 1 <b>FG</b> . 1 0
Pavlik, f Pagel, c Hall, g Fuerst, g Freel HARRISVILLE Gozdor, S. f Gozdor, J. f Coseo, c	11 4 3 1 <b>FG</b> . 1 0 4
Pavlik, f Pagel, c Hall, g Fuerst, g Freel HARRISVILLE Gozdor, S. f Gozdor, J. f Coseo, c	11 4 3 1 <b>FG</b> . 1 0 4
Pavlik, f Pagel, c Hall, g Fuerst, g Freel HARRISVILLE Gozdor, S. f Gozdor, J. f Coseo, c Moore, g Shea, g Yokum	11 4 6 3 1 <b>FG</b> 7 1 0 4 0 1
Pavlik, f Pagel, c Hall, g Fuerst, g Freel HARRISVILLE Gozdor, S. f Gozdor, J. f Coseo, c Moore, g Shea, g Yokum Fritz	11 4 6 3 1 FG 7 1 0 4 0 1 0
Pavlik, f Pagel, c Hall, g Fuerst, g Freel HARRISVILLE Gozdor, S. f Gozdor, J. f Coseo, c Moore, g Shea, g Yokum Fritz Smith	11 4 6 3 1 <b>FG</b> 7 1 0 4 0 1 0 0
Pavlik, f Pagel, c Hall, g Fuerst, g Freel HARRISVILLE Gozdor, S. f Gozdor, J. f Coseo, c Moore, g Shea, g Yokum Fritz	11 4 6 3 1 FG 7 1 0 4 0 1 0 0 2

**E. D. Durated Continued from First Page.)** Mrs. Jesse Bennington has been visiting relatives at Lapeer. Mr. and Mrs. Conrad Carlson Mr. and Mrs. Conrad Carlson

FT TP

have been visiting with friends and relatives in Ohio. Mrs. Mathew Kienholz visited with relatives in Ann Arbor recently.

Mr. and Mrs. Henry Bronson returned Saturday from a three-week vacation in Florida. On Sunday they were guests of their daughter, Mrs. Charles Kurtzrock, and Mr. Kurtzrock of Oscoda.

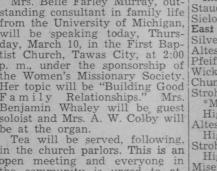


Bowling. Tawas City

Cardinals(Continued from First Page)(Continued from First P

another solution. The meeting closed with a feeling of little accomplishment among board members and in-terested citizens present. It ing to be held next Tuesday will produce a plan of action. The meeting closed with a feeling of little accomplishment in-terested citizens present. It is hoped that the committee meet-ing to be held next Tuesday will produce a plan of action. The meeting closed with a terested citizens present. It produce a plan of action. The meeting closed with a terested citizens present. It terested citizens pr produce a plan of action.

Family Life Consultant to Speak at Baptist Church



THE TAWAS HERALD

# Hosbach Appointed

the United States Treasury for Iosco County, it was announced by state chairman, Noble D. Travis of Detroit, last week.

24

has made its quota. The se sales were made through payroll savings plans, bond-a-month plans and over the counter purbond-a-month

**Killer Dogs Still Pose Serious Threat** 

Team High Series: Working-man's Store 2480; Sally's 2460; Drewrys 2395. Further information from Conservation Officer Arthur Leitz and the Iosco Sportsmen's Club Drewrys 2395. Individual High Single: B. Oates 226; M. Nash 197; M. Tos-ka 195. Individual High Series: A. Staudacher 520; M. Nelem 517; D. Sieloff 515. The sportsmen's Club pose a serious threat to this county's wintering deer herd, it was reported at the club's reg-ular meeting last Friday night. The sportsmen's club has asked for volunteers to help the confor volunteers to help the con-12 13

18 12 for voluncers to here the con-servation department in track-ing down the dogs which have killed a large number of deer in Alabaster and Sherman Town-ships. Those interested are re-quested to call Mr. Leitz for ar-

High Team Single: Altes 917; night, it was announced that the club would organize a hunter's Strohs 916. High Individual Series: Stan Misener 607; H. Dietzel 578. High Individual Single: J. Dod-son 231; Misener-L. Pfeiffer 225. The transformation of the series of the ser

eiffer 225. riday 26 10 22<sup>1</sup>/<sub>2</sub> 13<sup>1</sup>/<sub>2</sub> 20 16 20 16 Speakers were Matt Jordan of Mclvor, a veteran sportsman; John Byelich of Mio, district game manager, and Hans Peter-son of Grayling, district fish 16 16

n's 791: The sportsmen's club is mak-

# Interesting Discussion

by the members in conjunction peace with the evening's discussion. On

### **Miss McKiddie to Retire as Clerk**

Miss Sada McKiddie, clerk of Alabaster Township for the past 17 years, will retire. Miss McKiddie announced in the late sumie announced in the late sum-ner that she would not seek re-lection and at the caucus Tues-ay evening Donna Czaika was ominated clerk. Other candidates for township ffices are as follows: Henry

offices are as follows: Henry Oates, supervisor; Leona Ben-son, treasurer; Pearl Rose and

The hostess, Janet Palumbo, Bessey, highway commissioner; baked a cake while being timed William Makinen, justice of the

Benson, 4 year term, and Arthur Coash, fill vacancy; John Roiter, Frank Misko, Joseph Wemert ing public recognition to the On board of review. Claude

#### **Selected for Farm Tree Captain**

Edward F. Totton of Consu-mers Power Company, Cadillac, has been selected by the Michi-For best gan Tree Farm Committee as a area will work on Mr. Totton's

son, treasurer; Pearl Hose and Ida Wellna, trustees; William Bessey, highway commissioner; Michigan by the Michigan Forest Industries, in cooperation with the American Forest Products 222 Ninsing on Sunday evening. Miss 624: H. Belon 222; G. Tut wide empland to sell \$321,800, work as a membra of the case or the case or

# **Everything for** the Bride's Big Day

**Planning your wedding? Spring** and summer bride-elects will find many services available in the Tawases to add to the joy and beauty of this great occasion. Consult these firms with confidence for it is their aim to serve you - - -



type styles and quality

workmansship, a part of

every order, large or ssmall.

The Tawas Herald

Phone 68-W

Your attendants will treasure a gift of jewelry which will be a lasting reminder of this happy occasion.

> V. Miller JEWELER East Tawas



SALAD DRESSING

as a civic service for which there is no financial renumeration. In-quiries for further information

may be directed to its office in

Cadillac, Michigan.

dressed

m ):15 1-12	High Team Single: Chum's 791; Barnes 787; Beckett's 783. High Individual Series: D. Sieloff 537; B. Durant 503; Mary Lixey 497. High Individual Single: Mary Lixey 199; D. Sieloff 196; B. Durant 191. <b>Tawas City Commercial—Thurs.</b> Alpena Candy Co. 24 12 Weaver Radio 24 12 Lansky Service 23 13 Toms Pure Oil 2012 15 <sup>1/2</sup> Frankenmuth 19 <sup>1/2</sup> 16 <sup>1/2</sup> Tawas City Recreation 17 <sup>1/2</sup> 18 <sup>1/2</sup> Goebel Beer 15 21 A. F. L. 11 <sup>1/2</sup> 24 <sup>1/2</sup> Hester's Quality Market 8 <sup>1/2</sup> 27 <sup>1/2</sup> High Team Series: Lansky's 3053; Weaver 2978; Franken- muth 2975, * Individual High Series: J. Lansky 685; W. Pollard 668; R. Harmon 654. Team High Single: Lansky's 1091; Frankenmuth 1085; Weaver 1045-1023. Individual High Single: J. Lansky 286; W. Pollard 251; H. Bublitz 247.	ing plans to establish a youth trout-fishing project on Cold Creek, from the cut-off bridge to approximately 1,000 feet west of the Wilber Road bridge. Dr. E. B. "Ted" Cavell and Val Fallu are working out arrangements for permission from property owners along the creek for the project. Preliminary plans for the new project includes trash recep- tacles, picnic tables and steps over three fences in the area. Ob- structions will be placed in the stream to cause deep holes in the stream for good fishing pools and brush along the banks will be cut to provide better footing. Members were told that the Michigan Conservation Depart- ment will increase the planting of trout in the stream. The boys and girls committee of the Tawas Kiwanis Club' has been asked to sponsor the feeding of the trout. A pancake dinner is being planned by the club in April. A local restaurant owner has of- fered facilities for the supper.
3-14	Troit 3018; St. James Electric, Tawas City 3012; MacMurray's Rockets, Gladwin 2959; Goebel's, East Tawas 2943; Toms Pure Oil,	Position of Harbor Master Open Word was received recently from the Tawas Harbor Com- mittee that application forms prepared by the Michigan State Waterways Commission for the position of harbor master and as- sistant are presently in the hands of W. D. ("Mike") Nunn and Carl
0	1273; W. Mooney-C. Schwager, Gladwin 1239; B. Sager-D. Ul- rich, Tawas City 1226; R. Bublitz- E. Habermehl, Tawas City 1214; M. Nicholl-R. Winkel, Caseville 1211; L. Leslie-W. Pollard, Ta- was City 1209. Singles— T. Pendred, Tawas City 689:	B. Babcock at their respective places of business in East Tawas and Tawas City. Interested parties are urged to pick up the forms and complete and return to Mr. Nunn at East Tawas, whereupon the applicant will be advised of date, time and place for personal interview. There are two positions to be filled, that of barbor master as
6-17	<ul> <li>D. Carey, Detroit 667; R. Steinman, Midland 652; F. Reithel, Gladwin 645; C. Schwager, Gladwin 643; K. Downing, Akron 639; H. Thompson, Akron 636; J. Herrick, East Tawas 633; M. Blight, Midland 632; H. Lock Jr., Midland 626.</li> <li>All-Events—</li> <li>D. Carey, Detroit 1915; T. Scopanski, Caseville 1912; C. Sch-</li> </ul>	well as assistant. A spokesman for the committee said that the positions would pay \$75 and \$65 per week respectively. Work will commence May 18, 1955, on an eight-hour day basis, so continuing to June 18 and after such date on a 24-hour basis, which will alternate be- tween the two parties until Labor Day.
or iews	Caseville 1867; L. Pfeiffer, Tawas City 1843; R. Steinman, Midland 1825; M. Carley, Detroit 1817; H. Burtzloff, Tawas City 1811; R. Carley, Detroit 1806; L. Kna- black, Port Austin 1800; R. Bub- litz, Tawas City 1793; D. Ulrich, Tawas City 1790 Just below the mouth of the Detroit River where it joins	After Labor Day attendants will resume an eight-hour day until the middle of September, when the job will be closed down. Duties will involve policing of the dock and area, as well as the boats taking refuge at that point. Fuel will also be made available to the boat owners. Over 20 sparkling blue lakes
	Lake Erie rests the steamer, "Clarion," with the strangest of sunken cargoes: locomotives. ————————————————————————————————————	can be seen in a glance from the twin observation towers of the Irish Hills near Detroit. Michigan is the No. 1 producer of salt in the United States with at least 29 percent of the nation's total salt deposits.



